



Footway Gritting Routes

Updated: 02 Feb 2021

East Area Priority 1 Routes

Route Eo1 Kilmacolm PS

St Columba's PS St Columba's HS

Route Eo1A Kilmacolm Vaccination Centre

Route Eo2 Rainbow Family Centre

Route Eo3 **PG Community Campus**

St Francis' PS

Route Eo₅ Newark PS

St Michael's PS

Route Eo8A Parklea Covid Test Centre

Route Eo₉A Highholm Park & Ride

Route E10 St John's PS

Gibshill Children's Centre

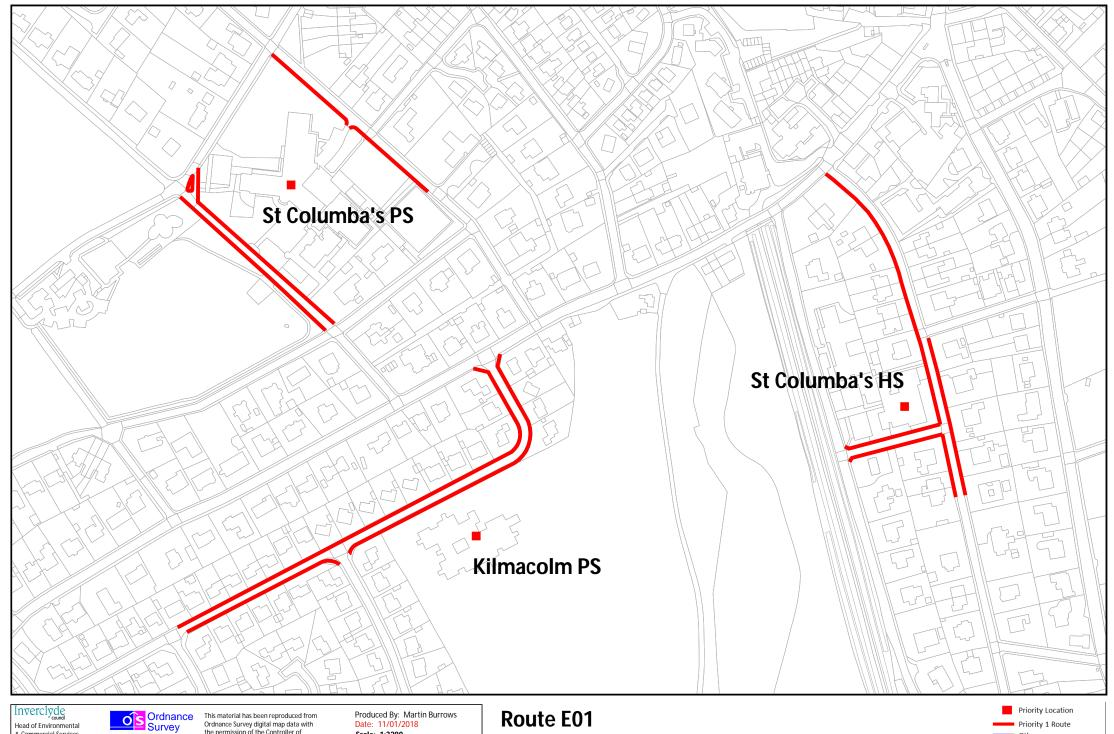
Route E₁₁ King's Oak PS

Route E₁₂ Lomond View Academy

Hillend Children's Centre

Glenbrae Children's Centre

All Saints PS



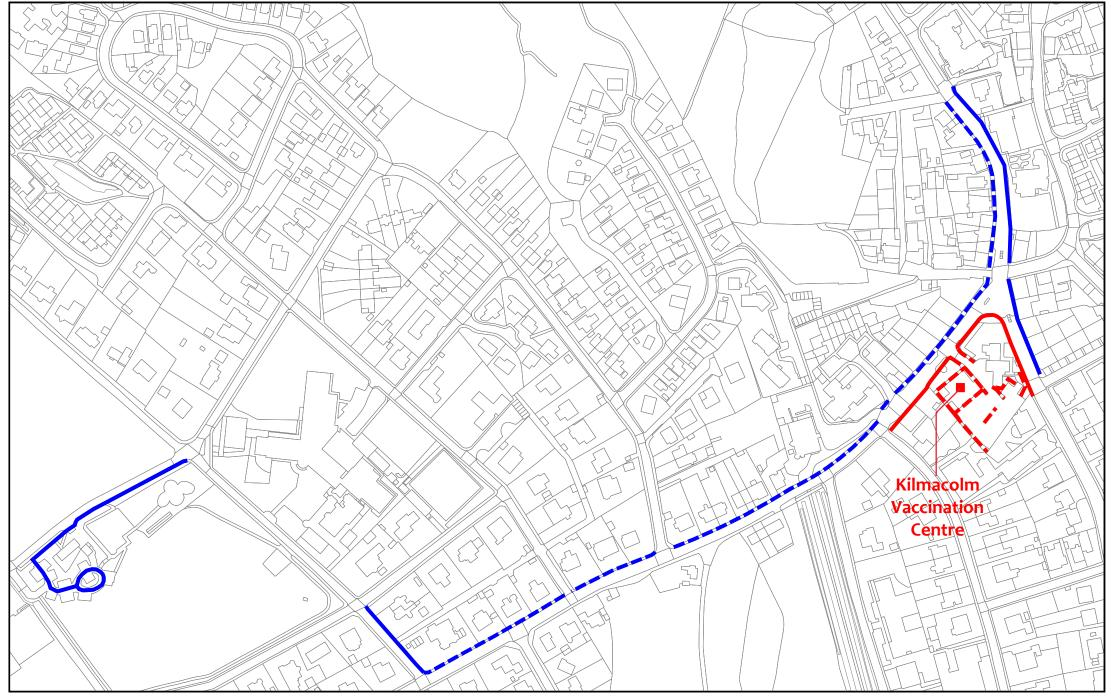
Licensed System Supplier

the permission of the Controller of Her Majesty's Stationery Office. © Crown copyright.

Licence Number: 100023421

Scale: 1:3200

Other Other (Hand Tools Only)



Inverclyde council Head of Environmental & Commercial Services Ingleston Park Cartsburn Street Greenock PA15 4UE

Ordnance Survey Licensed System Supplier

This material has been reproduced from Ordnance Survey digital map data with the permission of the Controller of Her Majesty's Stationery Office. © Crown copyright.

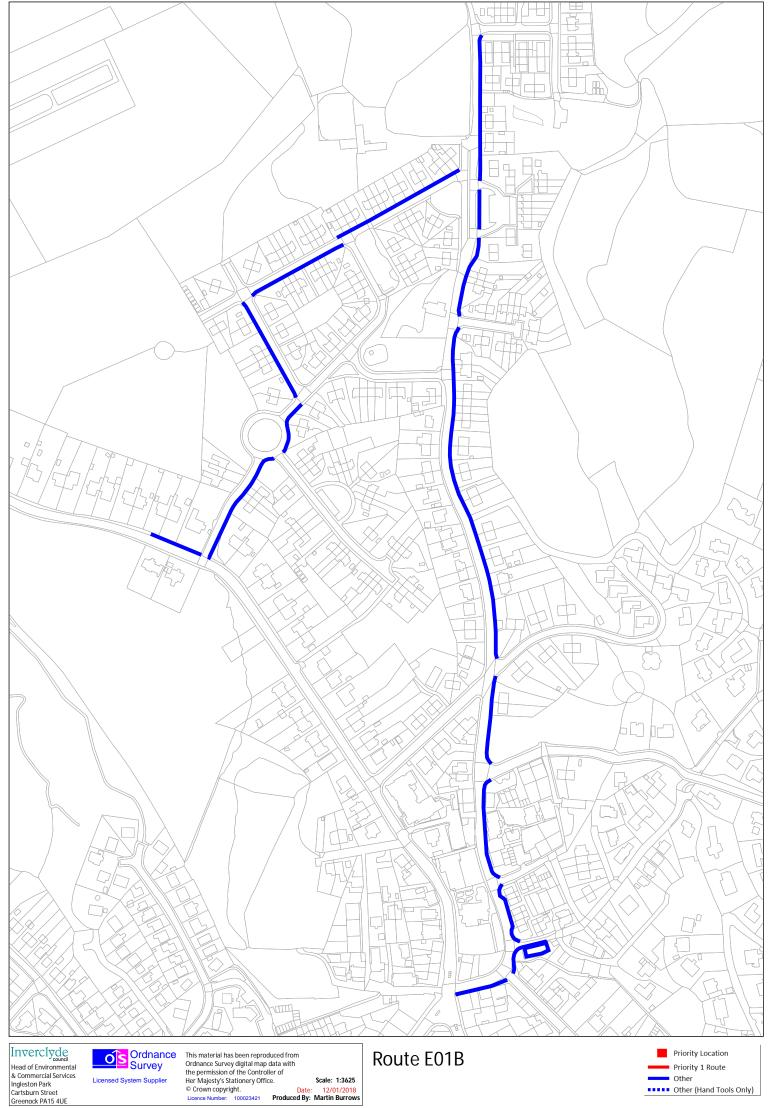
Licence Number:

Produced By: Martin Burrows Date: 12/01/2021

Scale: 1:3000

Route E01A

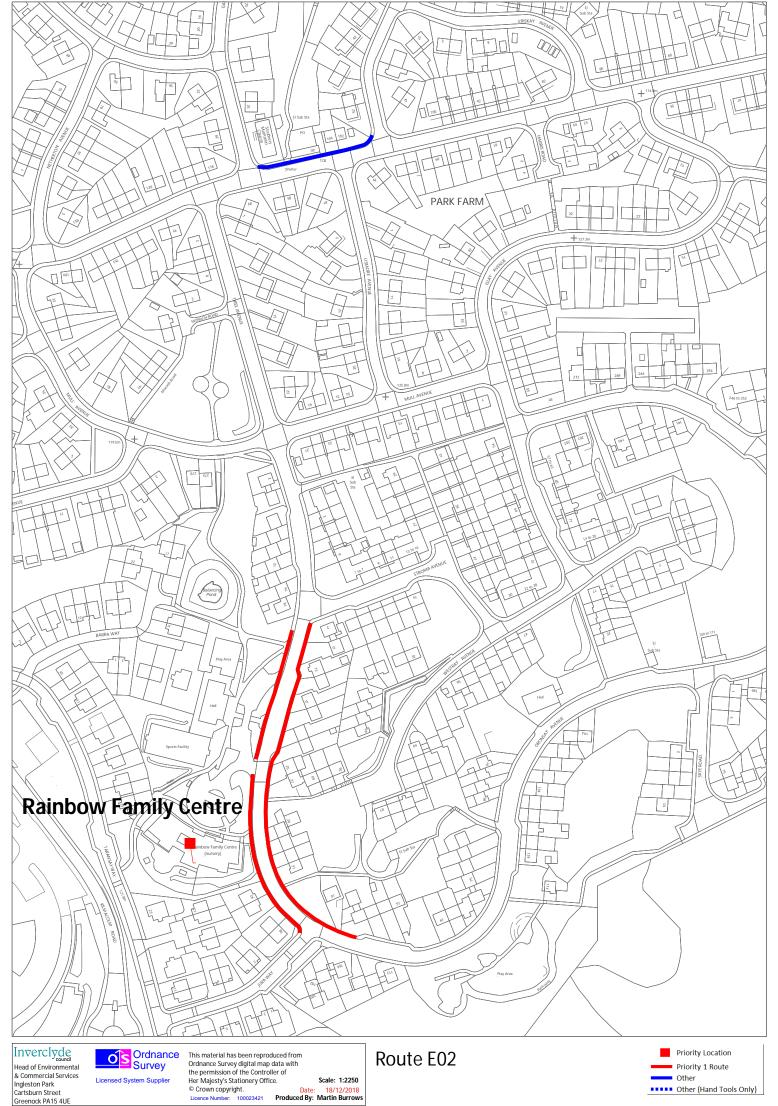
Vaccination Centre Priority 1



Invercipde council Head of Environmental & Commercial Services Ingleston Park Cartsburn Street Greenock PA15 4UE

Licensed System Supplier

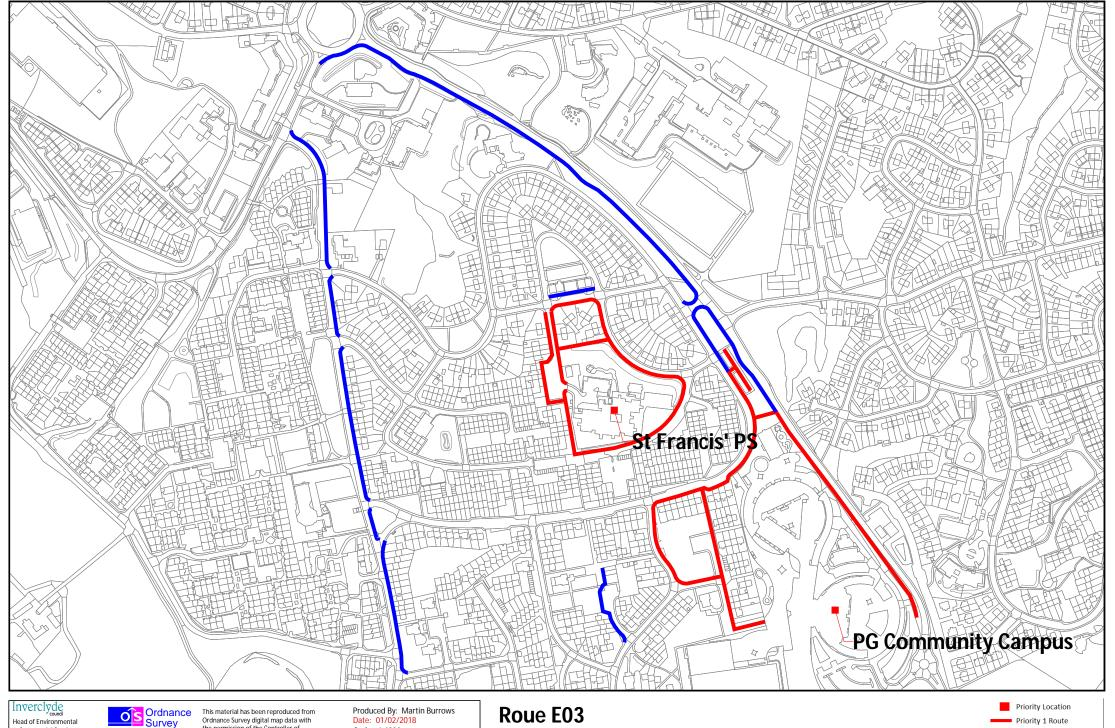
Other Other (Hand Tools Only)



Head of Environmental & Commercial Services Ingleston Park Cartsburn Street Greenock PA15 4UE

Licensed System Supplier

Other Other (Hand Tools Only)



Ordnance Survey Licensed System Supplier

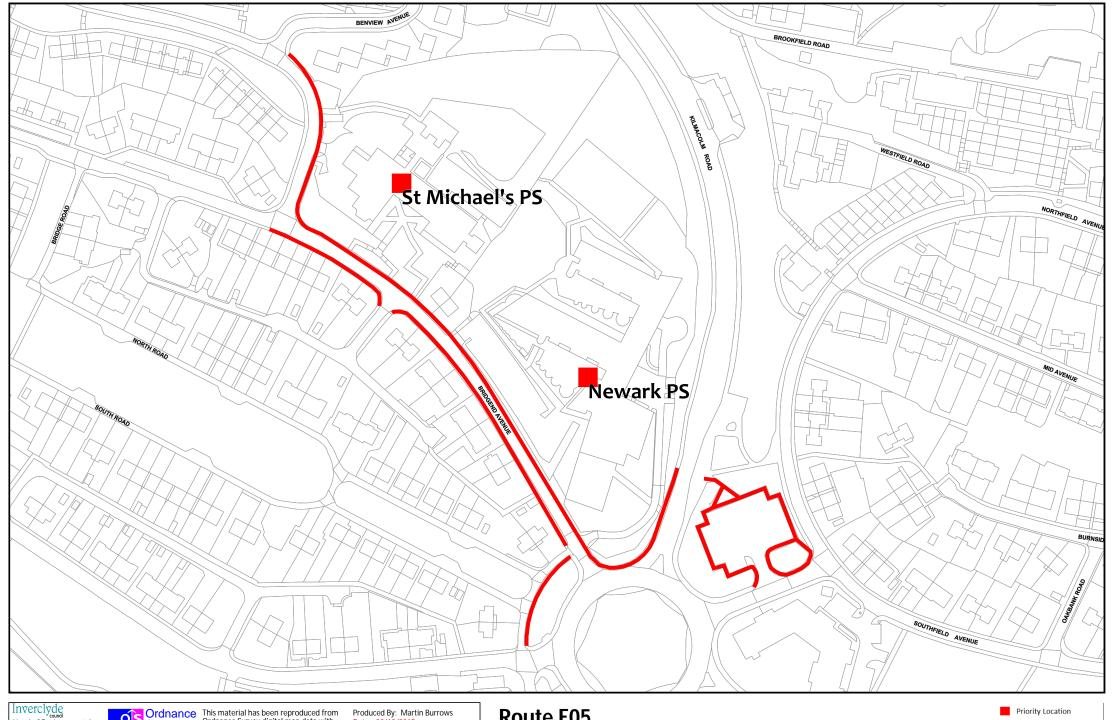
Ordnance Survey digital map data with the permission of the Controller of Her Majesty's Stationery Office. © Crown copyright.

Licence Number:

Produced By: Martin Burrows Date: 01/02/2018

Scale: 1:4800





Invercive
Head of Environmental
& Commercial Services Ingleston Park Cartsburn Street Greenock PA15 4UE

Licensed System Supplier

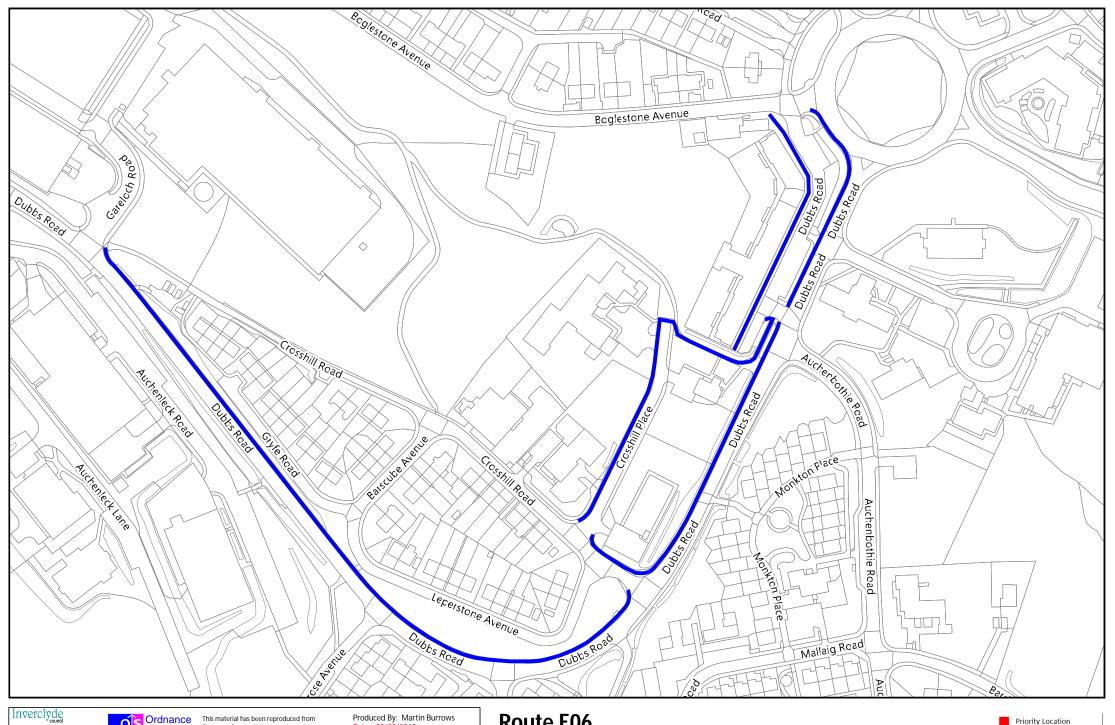
Ordnance
Survey

This material has been reproduced from Ordnance Survey digital map data with the permission of the Controller of Her Majesty's Stationery Office. © Crown copyright.

Licence Number: 100023421

Produced By: Martin Burrows Date: 22/10/2015 Scale: 1:2000





Head of Environmental & Commercial Services Ingleston Park Cartsburn Street Greenock PA15 4UE

Ordnance Survey Licensed System Supplier

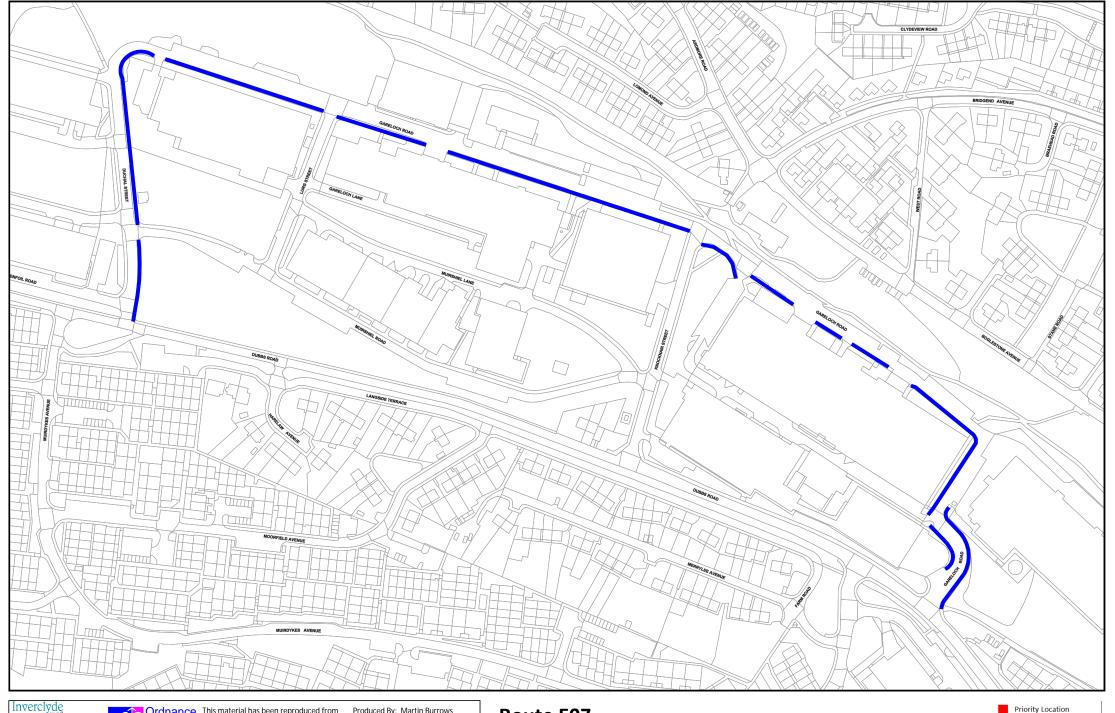
Ordnance Survey digital map data with the permission of the Controller of Her Majesty's Stationery Office. © Crown copyright.

Licence Number:

Produced By: Martin Burrows Date: 08/02/2019

Scale: 1:2109





Invercisde
Head of Environmental
& Commercial Services
Ingleston Park
Cartsburn Street
Greenock PA15 4UE

Licensed System Supplier

Ordnance Survey icensed System Supplier

This material has been reproduced from Ordnance Survey digital map data with the permission of the Controller of Her Majesty's Stationery Office.

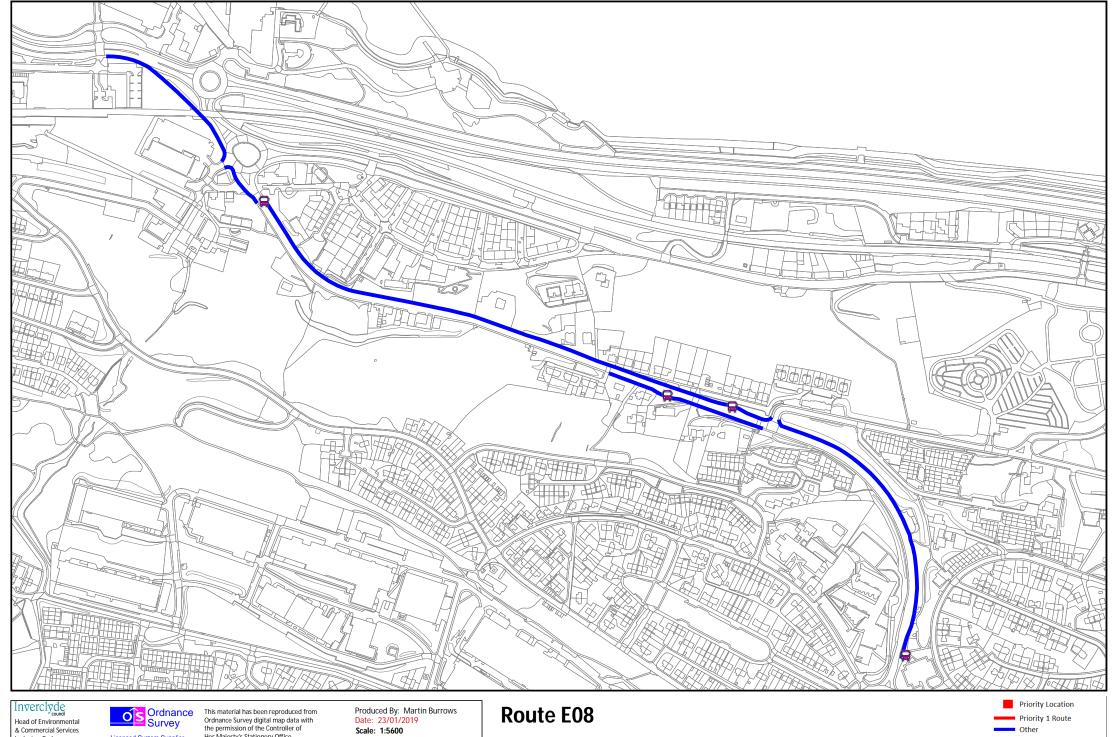
© Crown copyright.

Licence Number: 100023421

Produced By: Martin Burrows Date: 22/10/2015

Scale: 1:2800





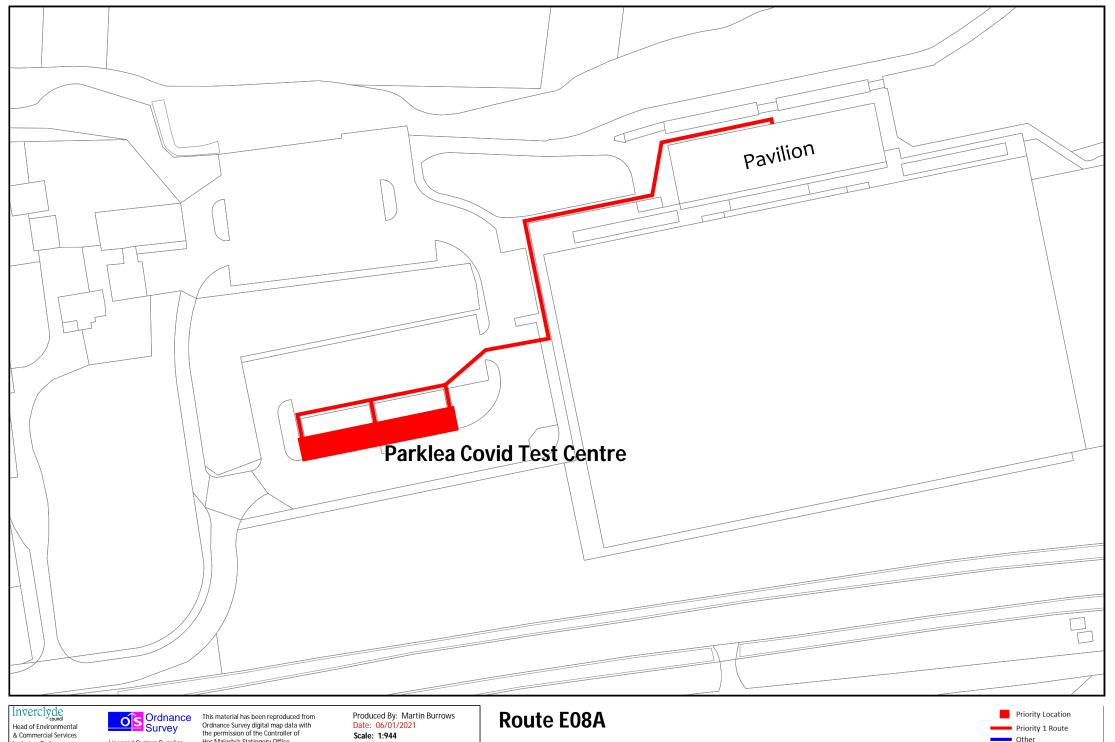
Inverclyde Council Head of Environmental & Commercial Services Ingleston Park Cartsburn Street Greenock PA15 4UE

Ordnance Survey Licensed System Supplier

This material has been reproduced from Ordnance Survey digital map data with the permission of the Controller of Her Majesty's Stationery Office.
© Crown copyright.

Licence Number: 100023421

Priority 1 Route Other Other (Hand Tools Only)



Ingleston Park Cartsburn Street Greenock PA15 4UE

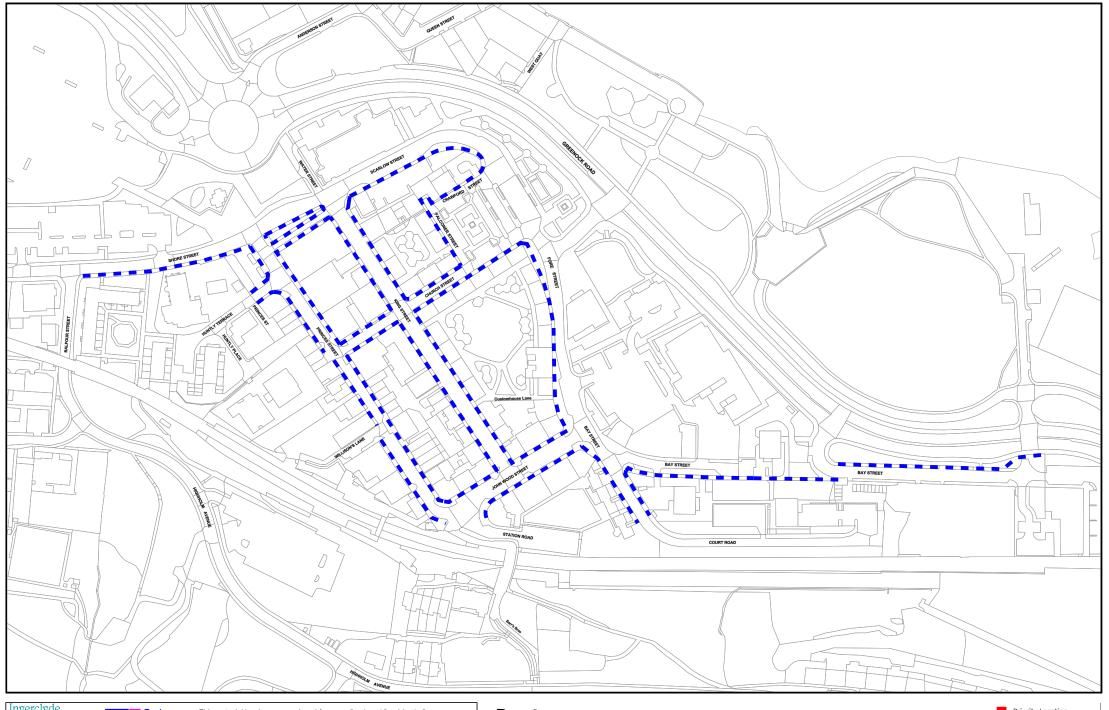
Ordnance Survey Licensed System Supplier

Ordnance Survey digital map data with the permission of the Controller of Her Majesty's Stationery Office. © Crown copyright.

Licence Number: 100023421

Route E08A





Invercisde
Head of Environmental
& Commercial Services
Ingleston Park
Cartsburn Street
Greenock PA15 4UE

Ordnance Survey icensed System Supplier

This material has been reproduced from Ordnance Survey digital map data with the permission of the Controller of Her Majesty's Stationery Office.

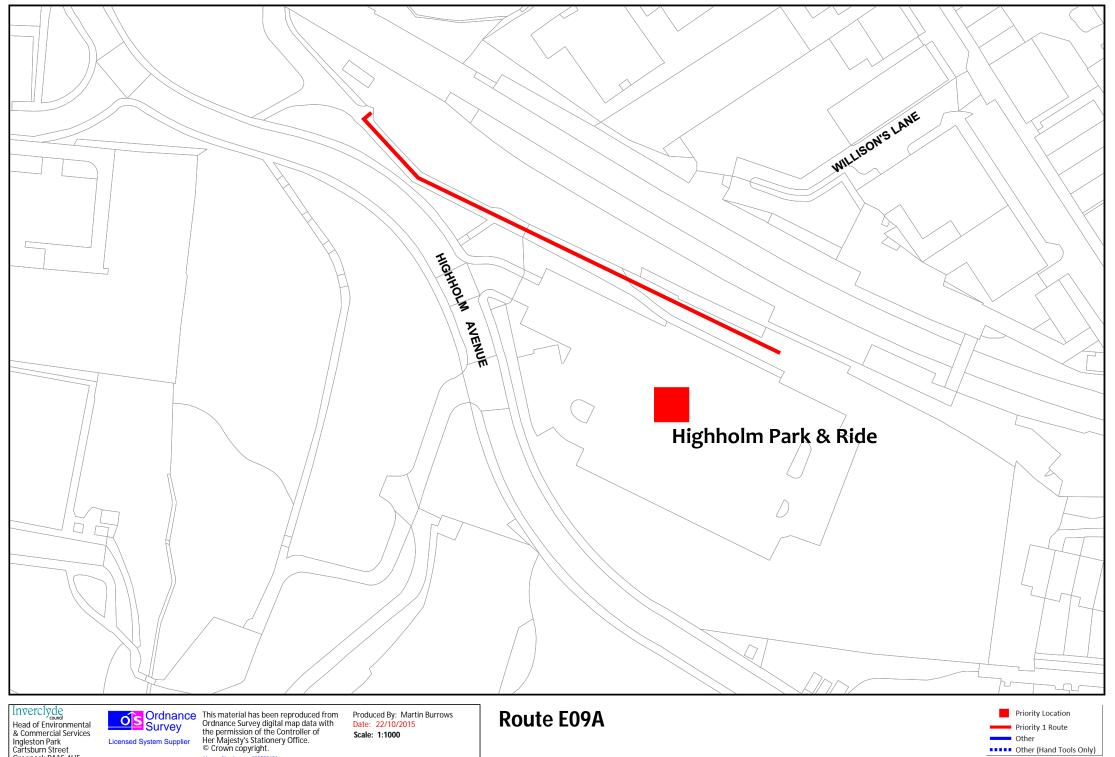
© Crown copyright. Licensed System Supplier

Licence Number: 100023421

Produced By: Martin Burrows Date: 22/10/2015 Scale: 1:2800

Route 09





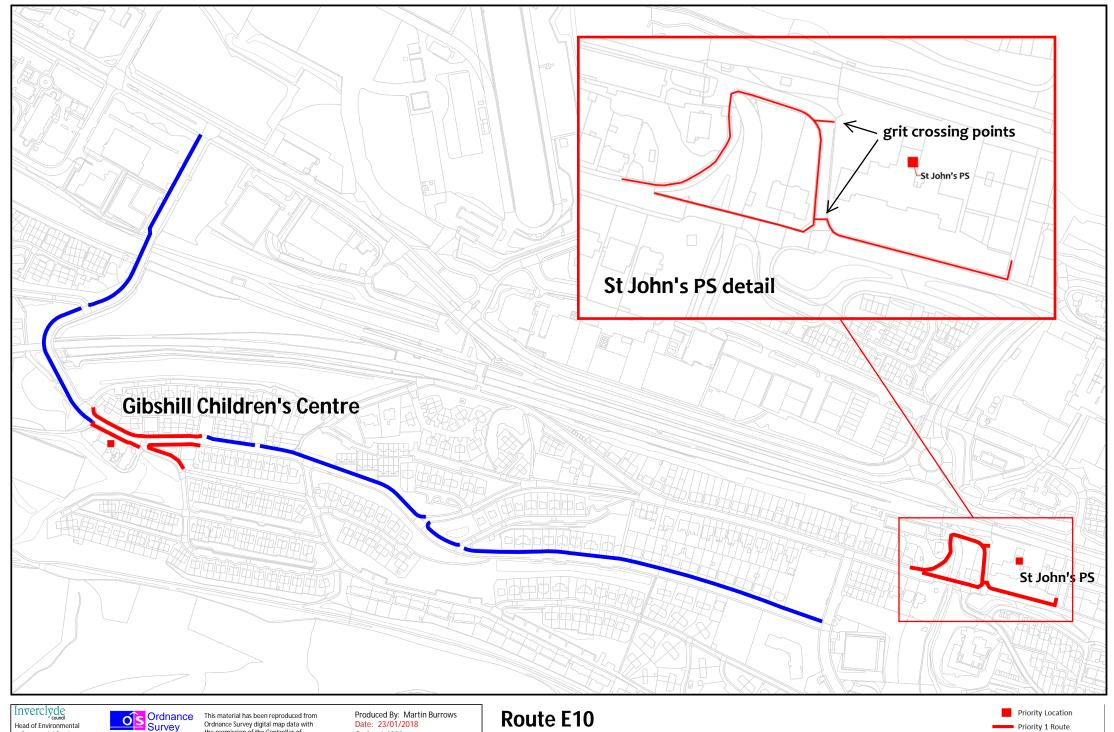
Invercivde
Head of Environmental
& Commercial Services
Ingleston Park
Cartsburn Street
Greenock PA15 4UE

Licensed System Supplier

Licence Number: 100023421

Scale: 1:1000





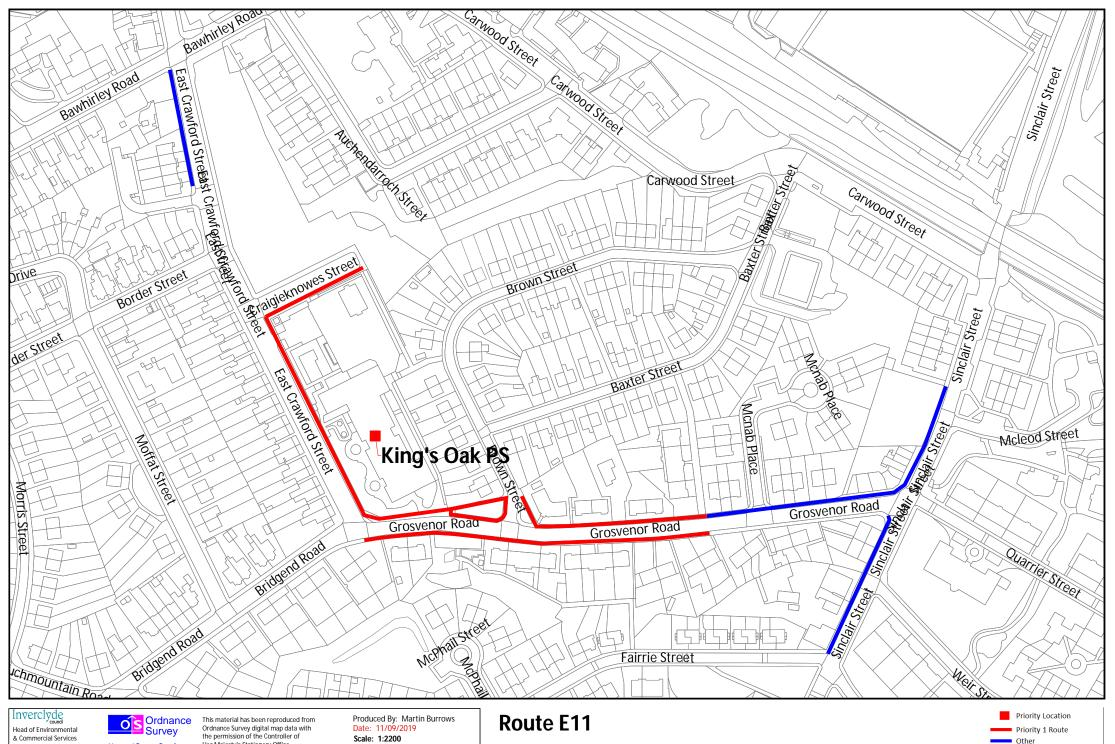
Ordnance Survey Licensed System Supplier

Ordnance Survey digital map data with the permission of the Controller of Her Majesty's Stationery Office. © Crown copyright.

Licence Number: 100023421

Produced By: Martin Burrows Date: 23/01/2018 Scale: 1:4800



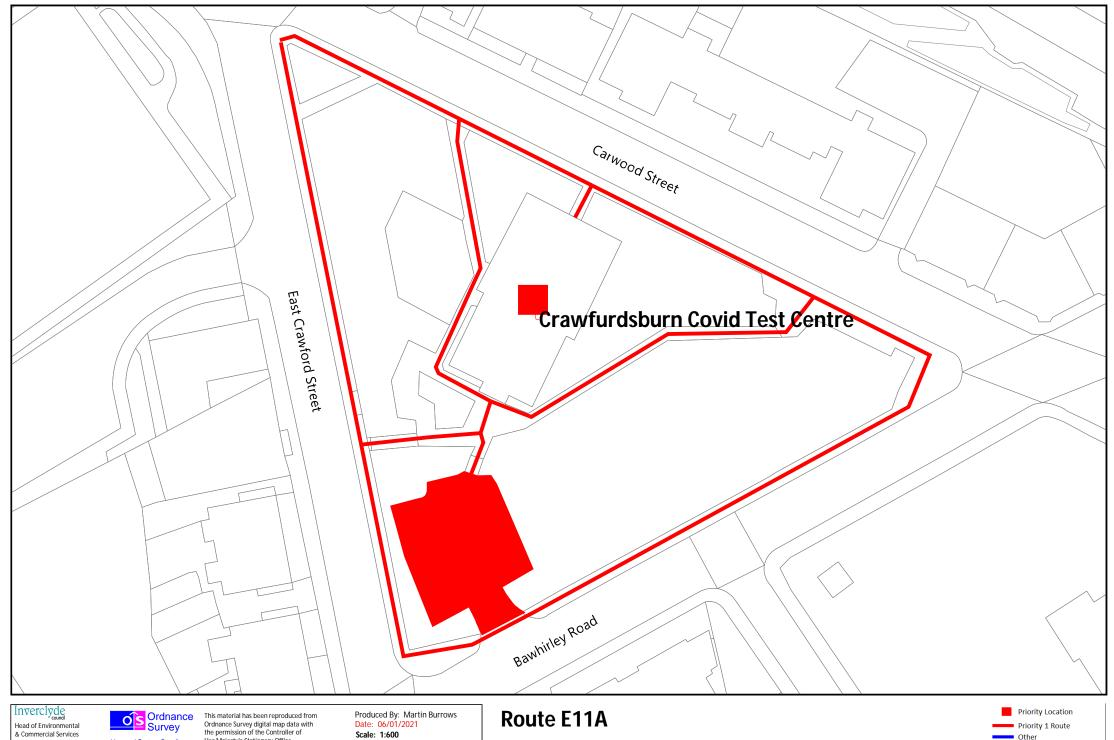


Ingleston Park Cartsburn Street Greenock PA15 4UE Licensed System Supplier

Her Majesty's Stationery Office. © Crown copyright.

Licence Number:

Other (Hand Tools Only)

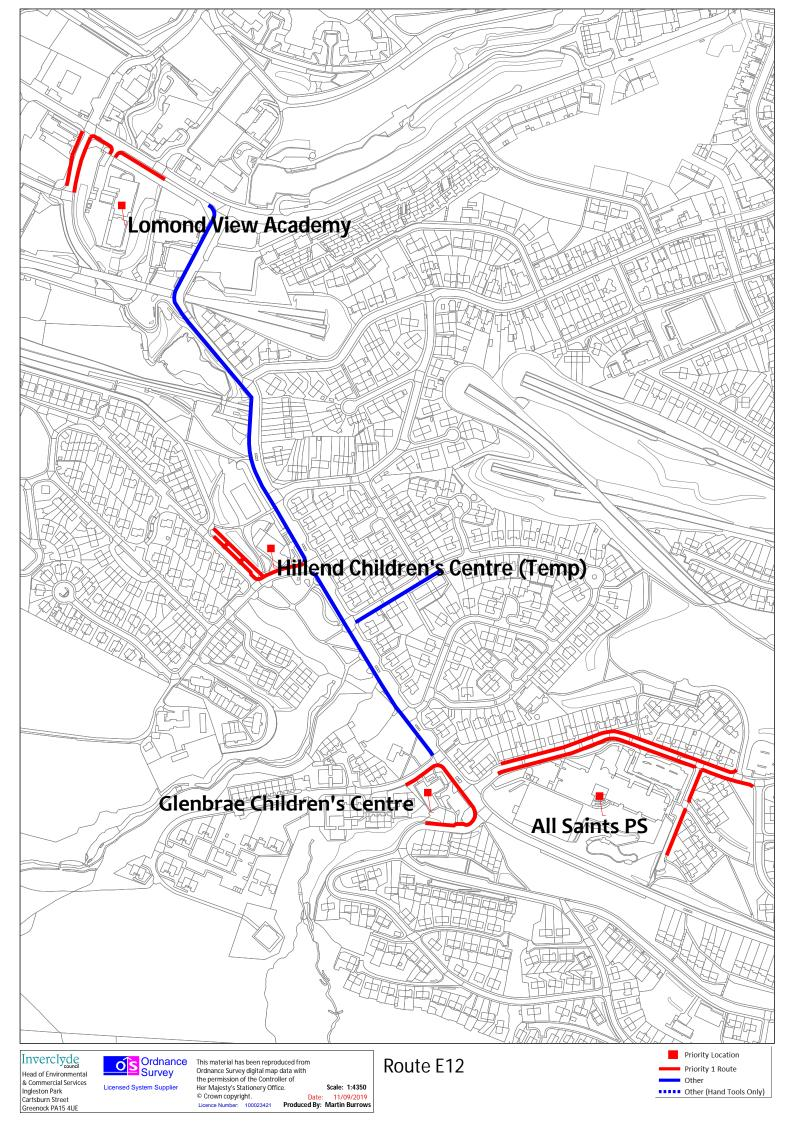


Ordnance Survey Licensed System Supplier

Ordnance Survey digital map data with the permission of the Controller of Her Majesty's Stationery Office. © Crown copyright.

Licence Number: 100023421

Priority 1 Route Other Other (Hand Tools Only)



West Area Priority 1 Routes

Route Wo1A Greenock Town Hall Vaccination Centre

Route Wo4 St Mary's PS (Bus Pick-up Points)

Glenpark Early Learning Centre

Cedars School
Ardgowan PS

Route Wo5 Wellpark Children's Centre

Fitzgerald Centre

Route Wo6 St Patrick's PS

Notre Dame HS

Route Wo7 Whinhill PS

Route Wo8 Lady Alice PS

St Joseph's PS

Route Wo9 Clydeview Academy (Mallard Cres gate)

Route W12 Clydeview Academy (Burnside Rd gate)

Route W15 Inverclyde Academy (Cumberland Rd gate)

Aileymill PS (Cumberland Rd gate)

St Andrew's PS

St Mary's PS (decanted to former Sacred Heart PS)

Route W16 Inverclyde Academy (Auchmead Rd gate)

Aileymill PS (Norfolk Rd gate)

Route W18 St Ninian's PS

St Columba's HS

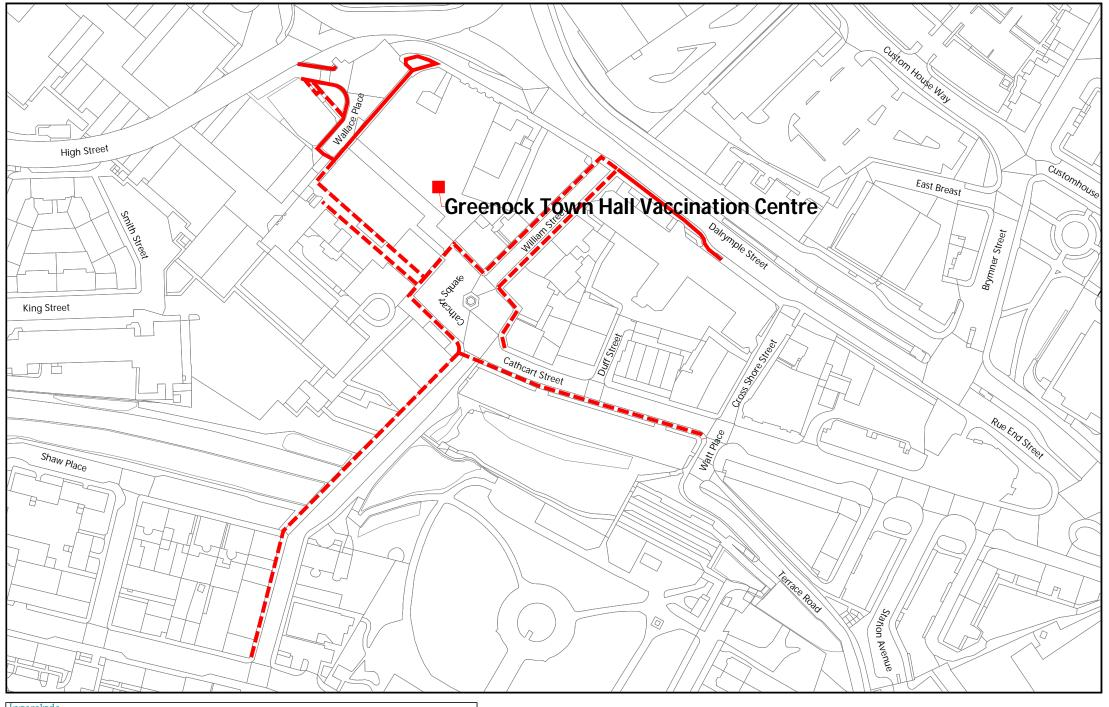
Moorfoot Nursery/Garvel Centre

Route W19 Gourock PS

Binnie St Children's Centre

Route W20 Inverkip PS

Route W22 Wemyss Bay PS



Inverciyde

Head of Environmental & Commercial Services Ingleston Park Cartsburn Street Greenock PA15 4UE Ordnance Survey This material has been reproduced from Ordnance Survey digital map data with the permission of the Controller of Her Majesty's Stationery Office.

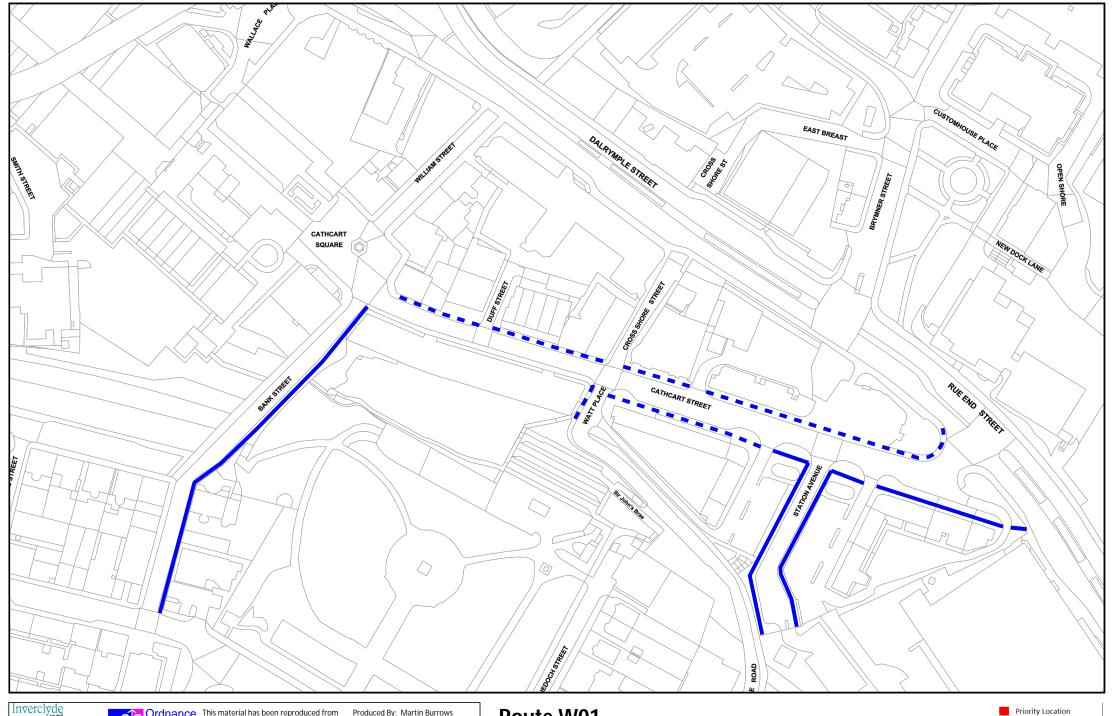
© Crown copyright.

Produced By: Martin Burrows Date: 02/02/2021

Scale: 1:1800

Route W01A

Greenock Town Hall Vaccination Centre



Invercive
Head of Environmental
& Commercial Services Ingleston Park Cartsburn Street Greenock PA15 4UE

Licensed System Supplier

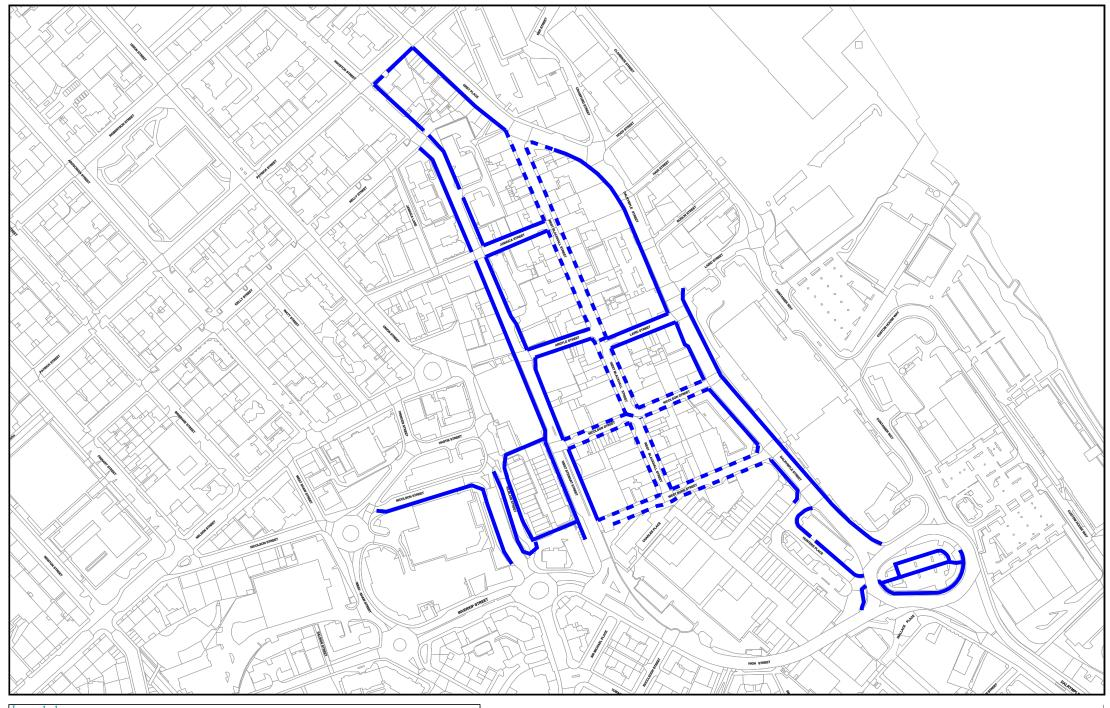
Ordnance Survey

This material has been reproduced from Ordnance Survey digital map data with the permission of the Controller of Her Majesty's Stationery Office. © Crown copyright.

Licence Number: 100023421

Produced By: Martin Burrows Date: 22/10/2015 Scale: 1:1800





Invercisde
Head of Environmental
& Commercial Services
Ingleston Park
Cartsburn Street
Greenock PA15 4UE

Licensed System Supplier

Ordnance
Survey

icensed System Supplier

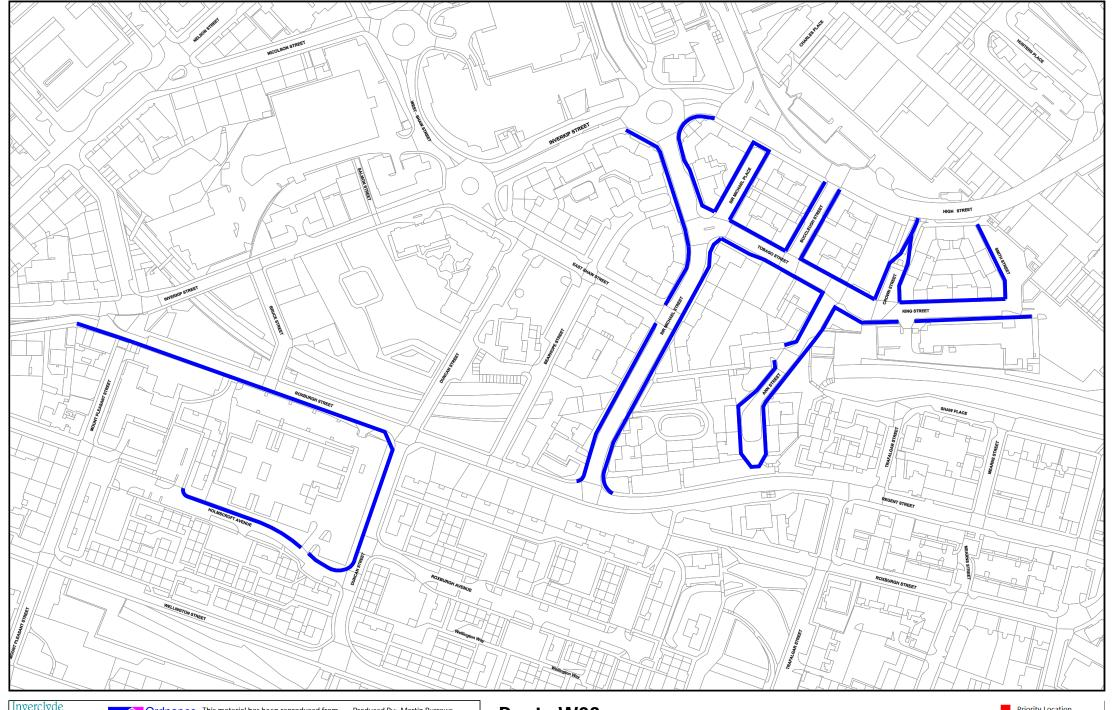
This material has been reproduced from Ordnance Survey digital map data with the permission of the Controller of Her Majesty's Stationery Office.

© Crown copyright.

Licence Number: 100023421

Produced By: Martin Burrows Date: 22/10/2015 Scale: 1:3800





Invercivde
Head of Environmental
& Commercial Services
Ingleston Park
Cartsburn Street
Greenock PA15 4UE

Licensed System Supplier

Ordnance
Survey

icensed System Supplier

This material has been reproduced from Ordnance Survey digital map data with the permission of the Controller of Her Majesty's Stationery Office.

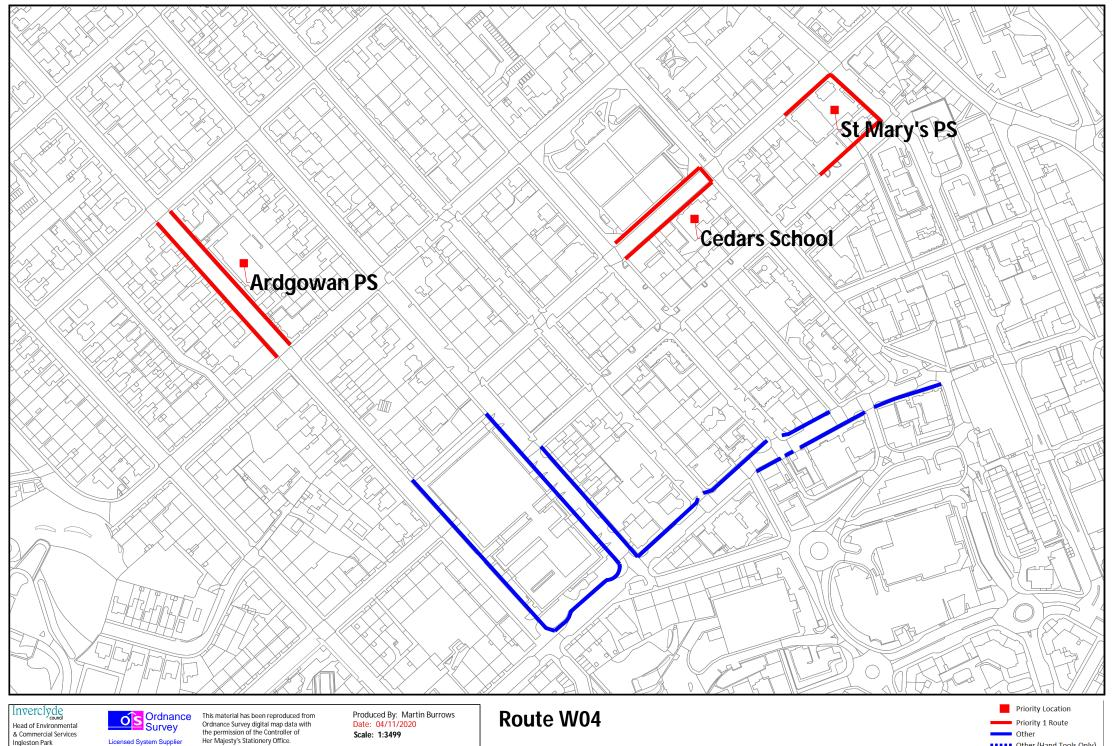
© Crown copyright.

Licence Number: 100023421

Produced By: Martin Burrows Date: 22/10/2015

Scale: 1:2800





Ingleston Park Cartsburn Street

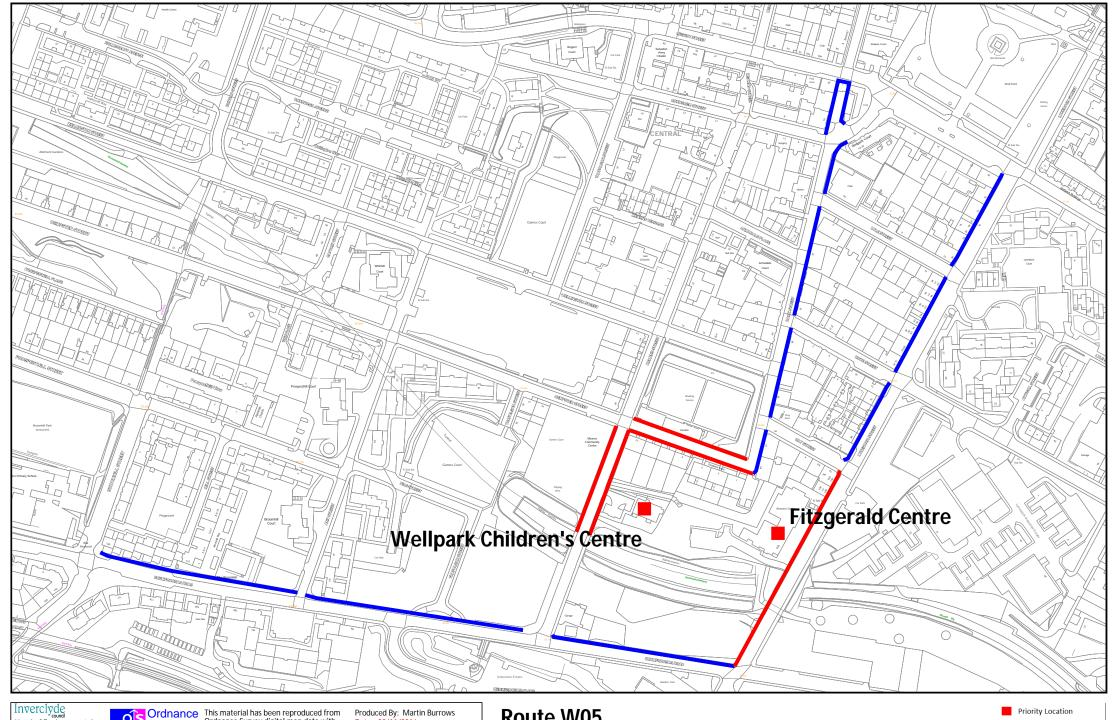
Greenock PA15 4UE

© Crown copyright.

Licence Number:

St Mary's PS back after decant

Other (Hand Tools Only)



Invercisde
Head of Environmental
& Commercial Services
Ingleston Park
Cartsburn Street
Greenock PA15 4UE

Licensed System Supplier

Ordnance Survey

This material has been reproduced from Ordnance Survey digital map data with the permission of the Controller of Her Majesty's Stationery Office.

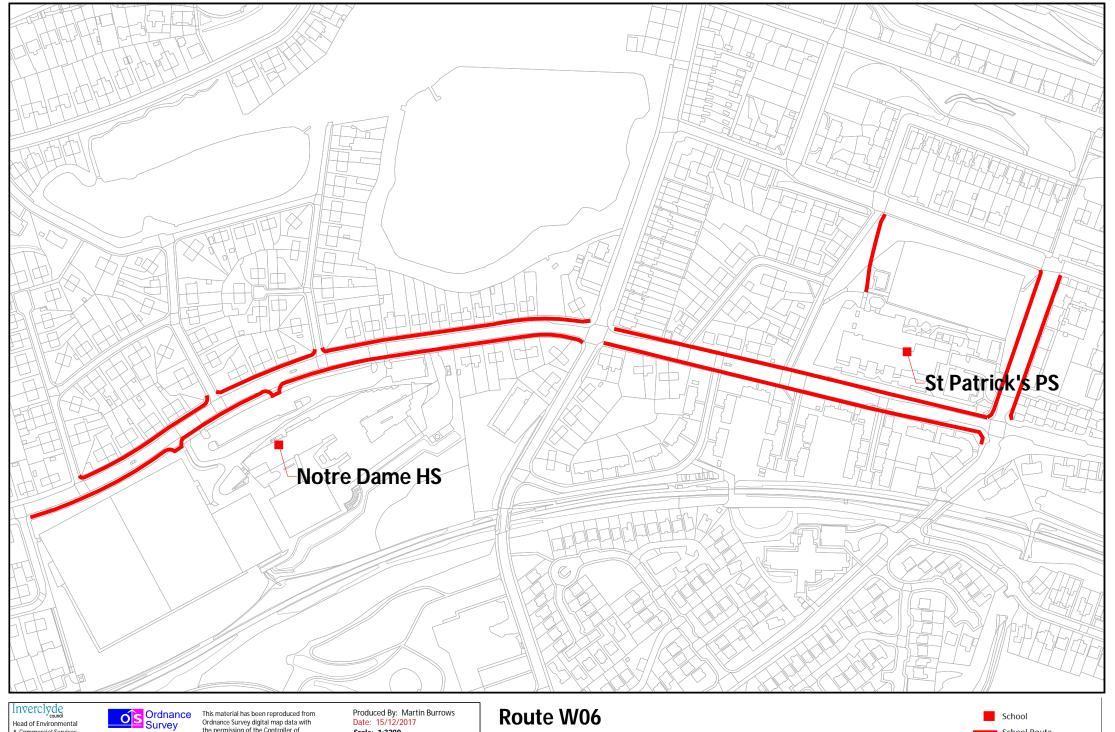
© Crown copyright.

Licence Number: 100023421

Produced By: Martin Burrows Date: 23/11/2016

Scale: 1:3300





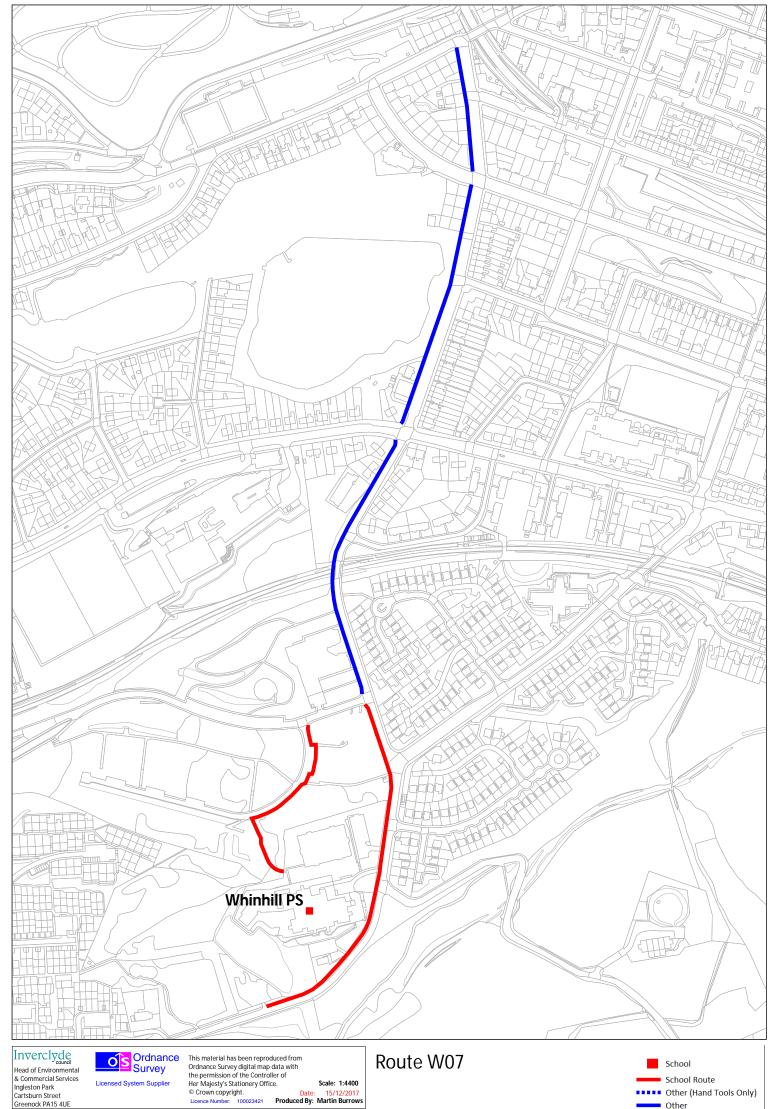
Licensed System Supplier

Ordnance Survey digital map data with the permission of the Controller of Her Majesty's Stationery Office. © Crown copyright.

Licence Number: 100023421

Scale: 1:3200

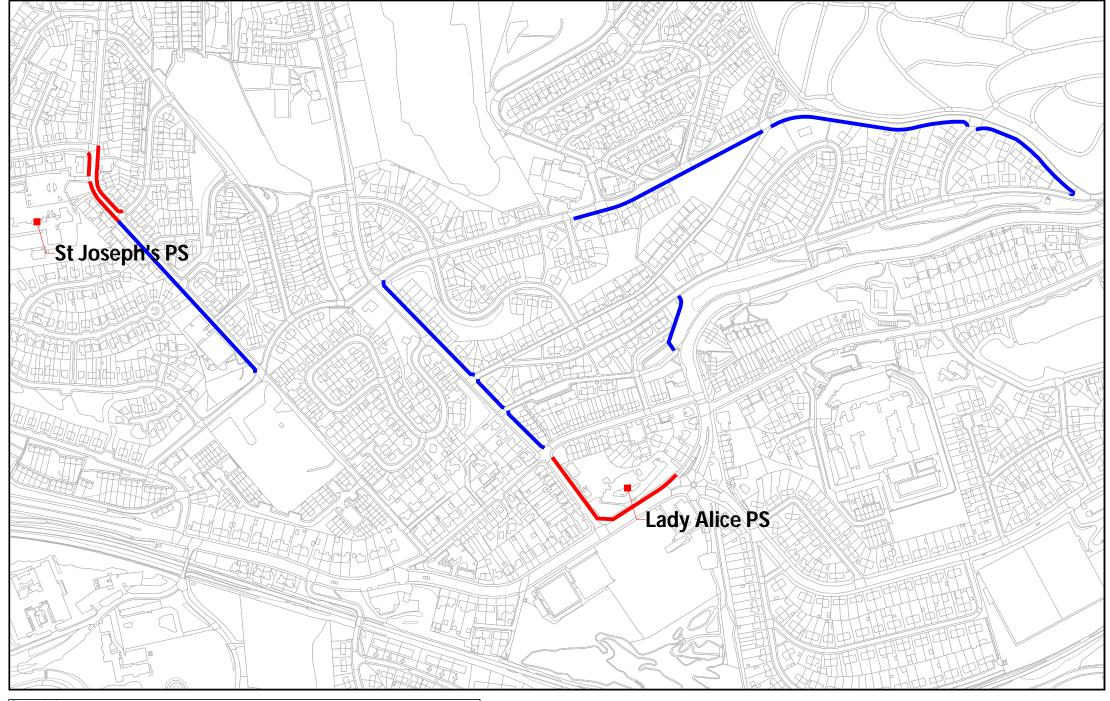
School Route Other (Hand Tools Only) Other



Invercipde Council Head of Environmental & Commercial Services Ingleston Park Cartsburn Street Greenock PA15 4UE

Licensed System Supplier

School Route Other (Hand Tools Only) Other



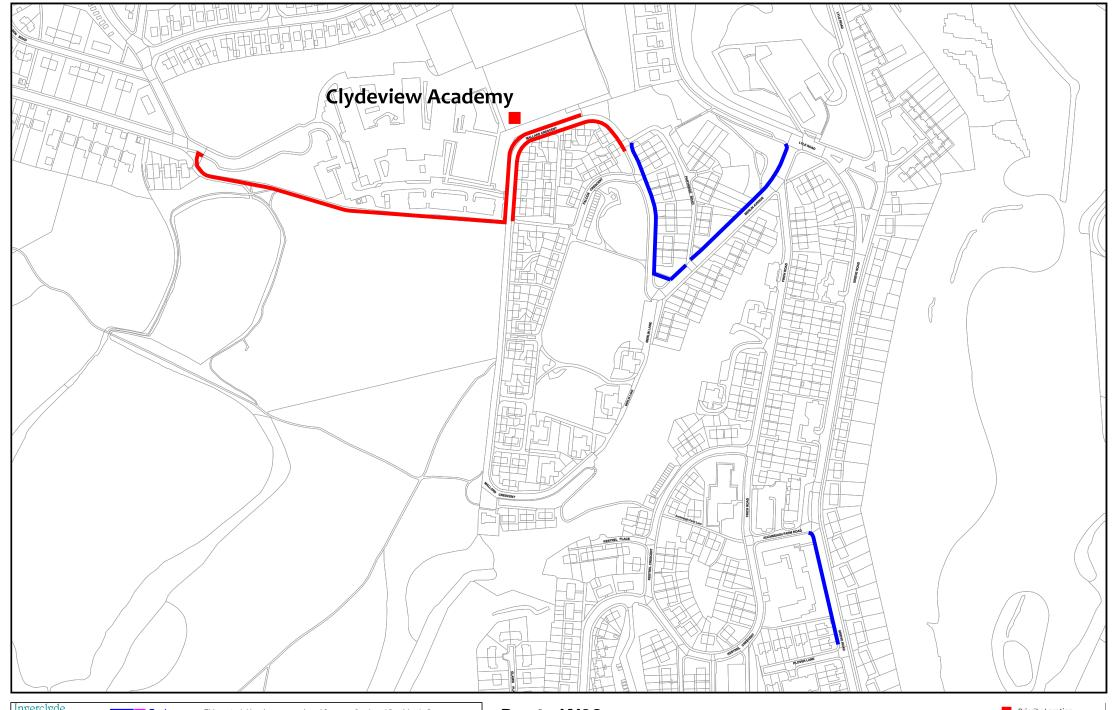
Inverciyde council Head of Environmental & Commercial Services Ingleston Park Cartsburn Street Greenock PA15 4UE

Ordnance Survey Licensed System Supplier

This material has been reproduced from Ordnance Survey digital map data with the permission of the Controller of Her Majesty's Stationery Office. © Crown copyright.

Licence Number:

Produced By: Martin Burrows Date: 03/09/2018 Scale: 1:5000



Invercisde
Head of Environmental
& Commercial Services
Ingleston Park
Cartsburn Street
Greenock PA15 4UE

Licensed System Supplier

Ordnance
Survey

d System Supplier

This material has been reproduced from Ordnance Survey digital map data with the permission of the Controller of Her Majesty's Stationery Office.

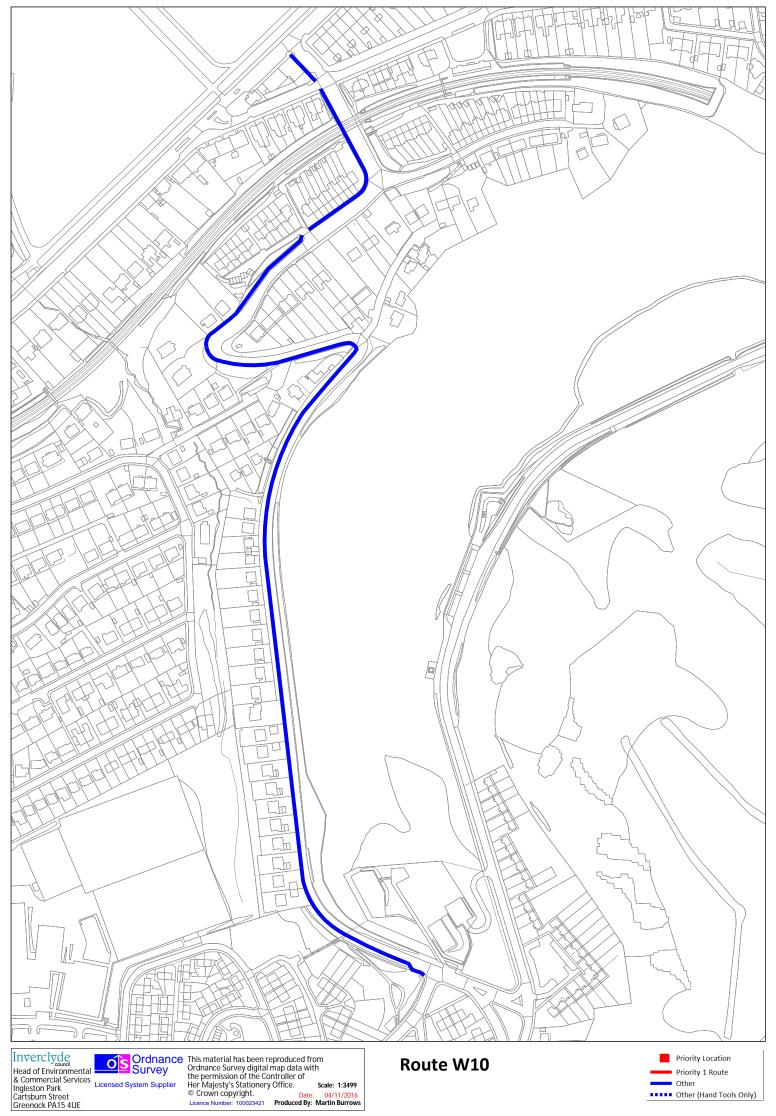
© Crown copyright.

Licence Number: 100023421

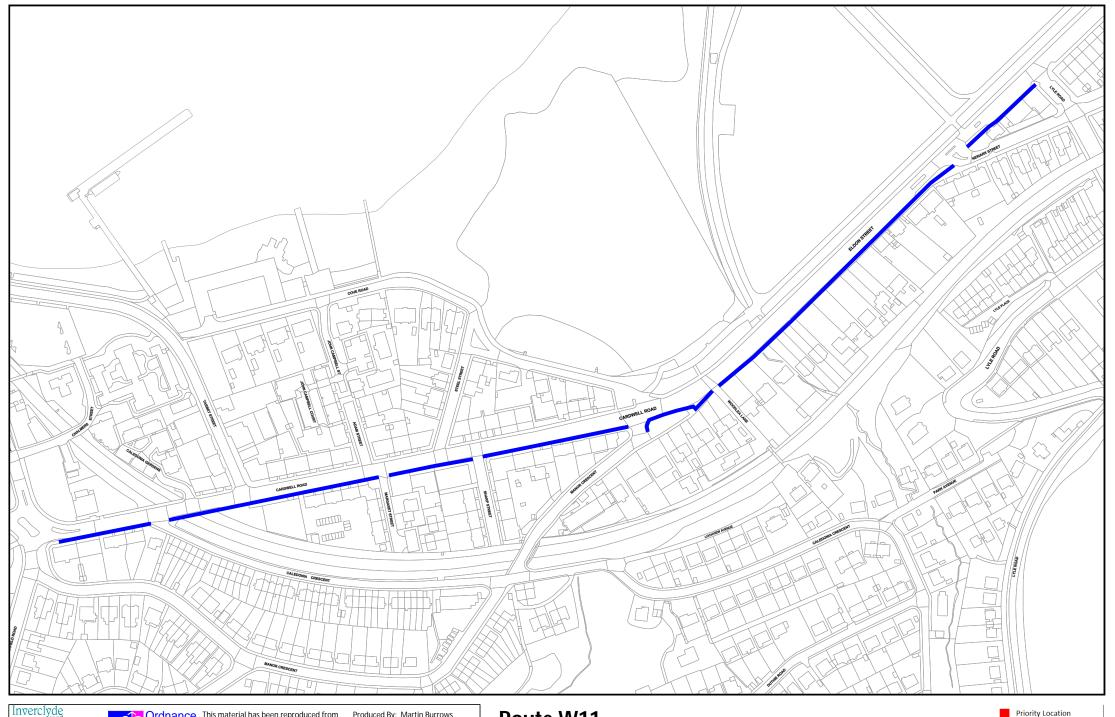
Produced By: Martin Burrows Date: 22/10/2015

Scale: 1:3800





Other Other (Hand Tools Only)



Invercivde
Head of Environmental
& Commercial Services
Ingleston Park
Cartsburn Street
Greenock PA15 4UE

Licensed System Supplier

Ordnance Survey icensed System Supplier

This material has been reproduced from Ordnance Survey digital map data with the permission of the Controller of Her Majesty's Stationery Office.

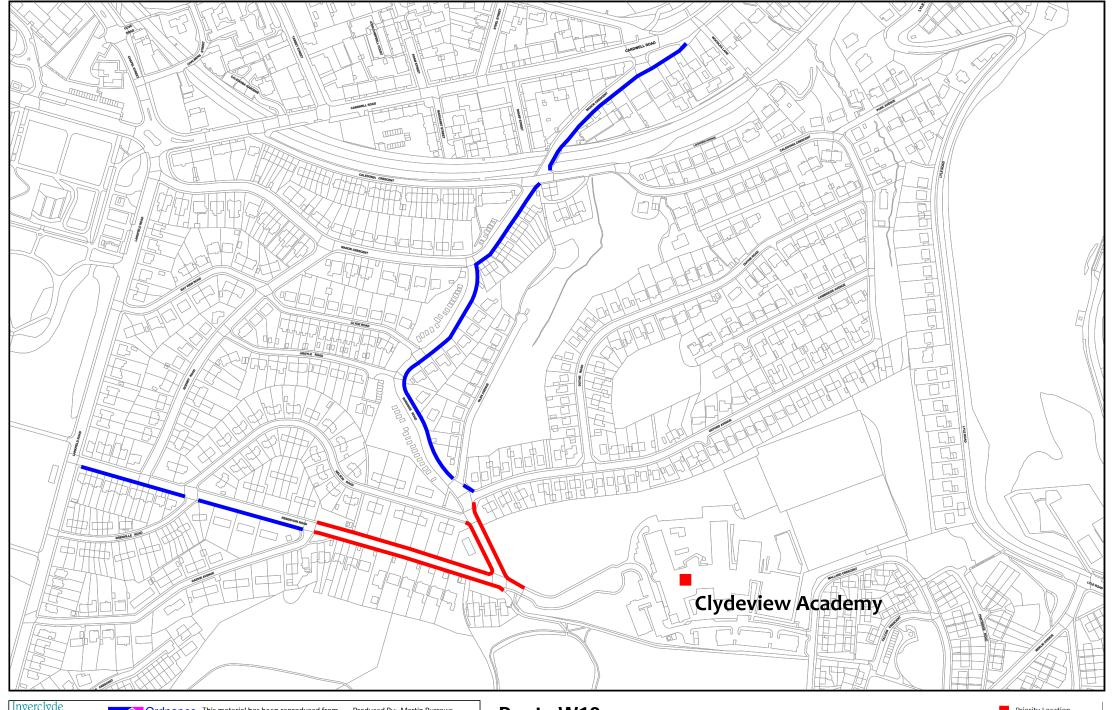
© Crown copyright.

Licence Number: 100023421

Produced By: Martin Burrows Date: 22/10/2015

Scale: 1:3200





Invercisde
Head of Environmental
& Commercial Services
Ingleston Park
Cartsburn Street
Greenock PA15 4UE

Ordnance
Survey

This material has been reproduced from Ordnance Survey digital map data with the permission of the Controller of Her Majesty's Stationery Office.

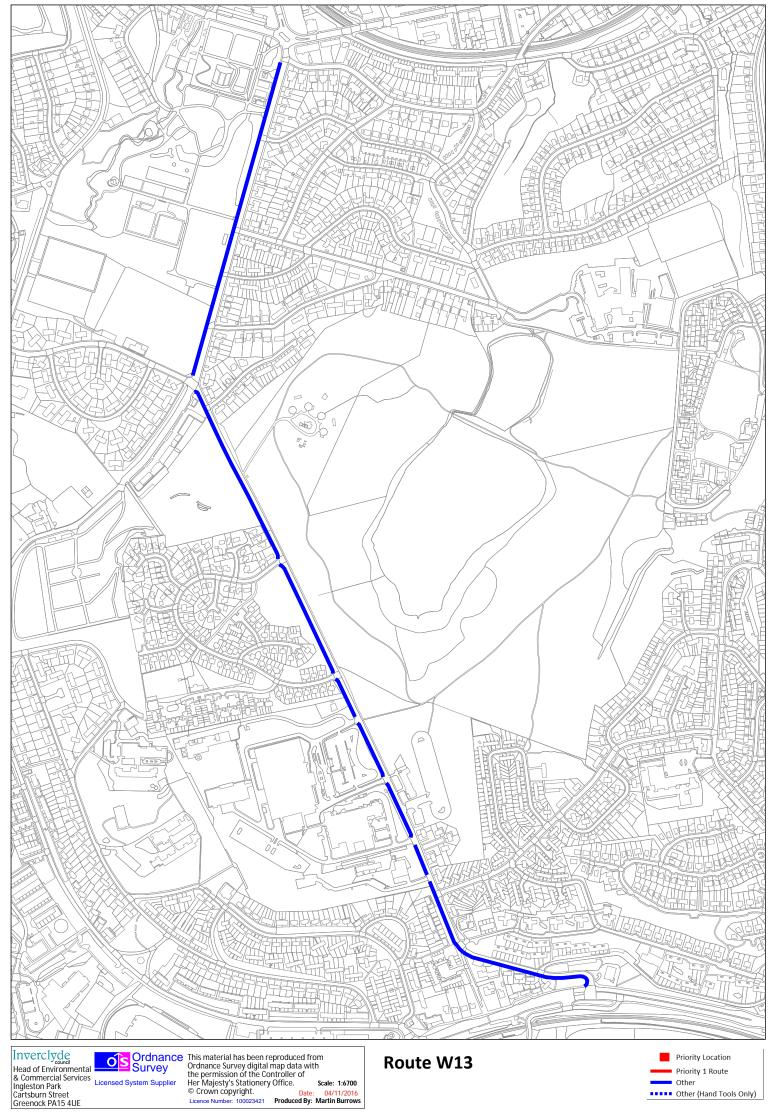
© Crown copyright. Licensed System Supplier

Licence Number: 100023421

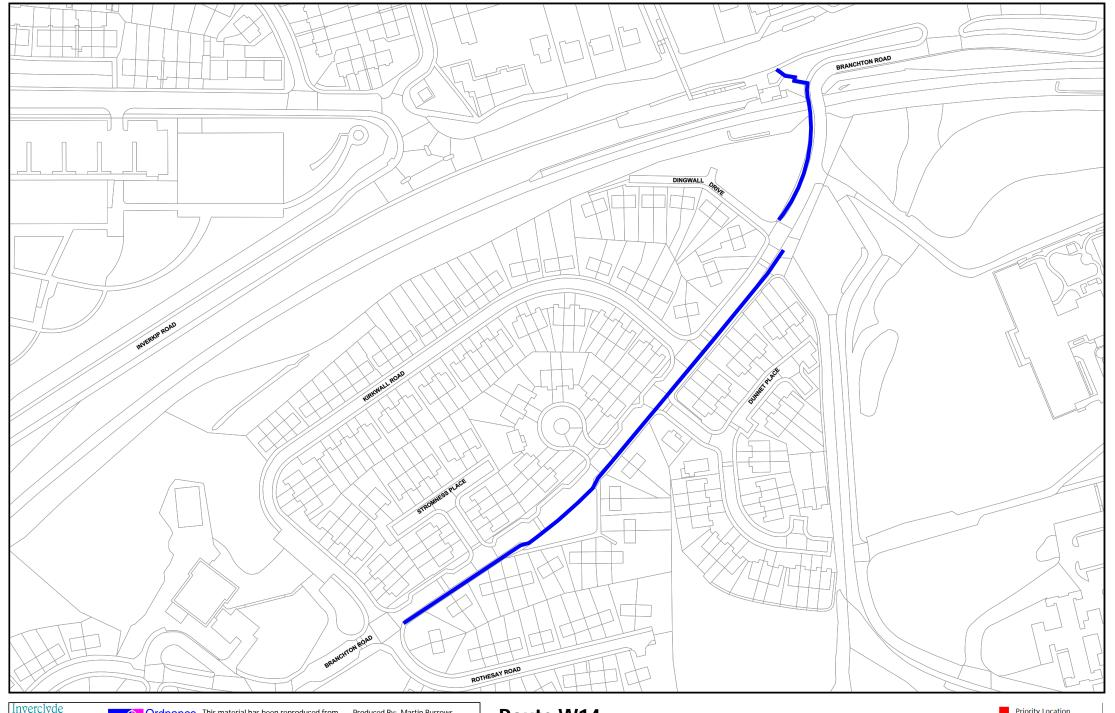
Produced By: Martin Burrows Date: 22/10/2015 Scale: 1:4000

Route W12

Priority Location Priority 1 Route Other Other (Hand Tools Only)



Priority 1 Route Other Other (Hand Tools Only)



Invercivde
Head of Environmental
& Commercial Services
Ingleston Park
Cartsburn Street
Greenock PA15 4UE

Ordnance Survey icensed System Supplier

This material has been reproduced from Ordnance Survey digital map data with the permission of the Controller of Her Majesty's Stationery Office.

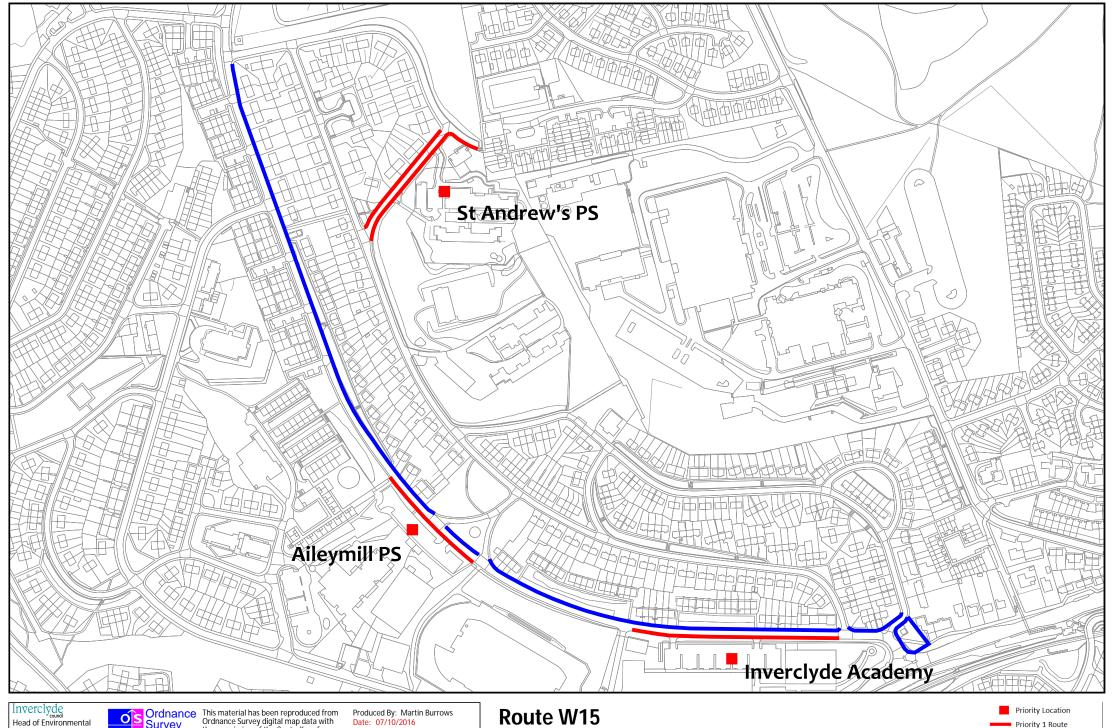
© Crown copyright. Licensed System Supplier

Licence Number: 100023421

Produced By: Martin Burrows Date: 22/10/2015

Scale: 1:2000





Invercisde
Head of Environmental
& Commercial Services
Ingleston Park
Cartsburn Street
Greenock PA15 4UE

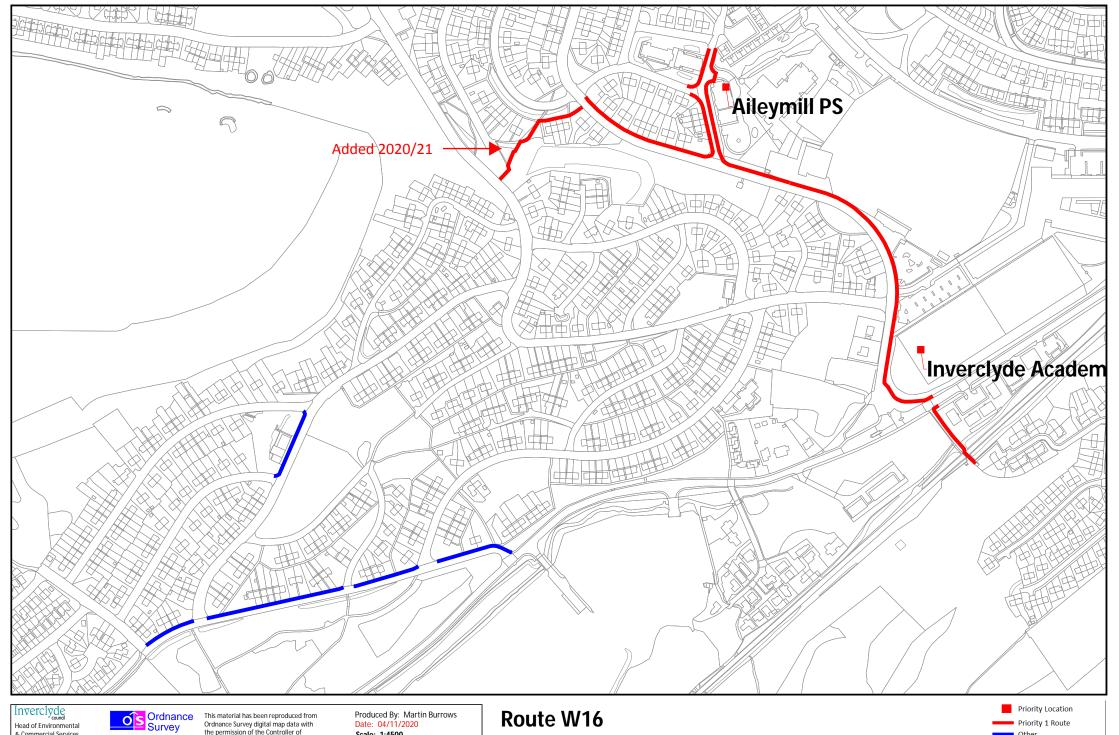
Ordnance Survey contains a specific ordnance Survey digital map data with the permission of the Controller of Her Majesty's Stationery Office.

© Crown copyright. Licensed System Supplier

Licence Number: 100023421

Scale: 1:4200





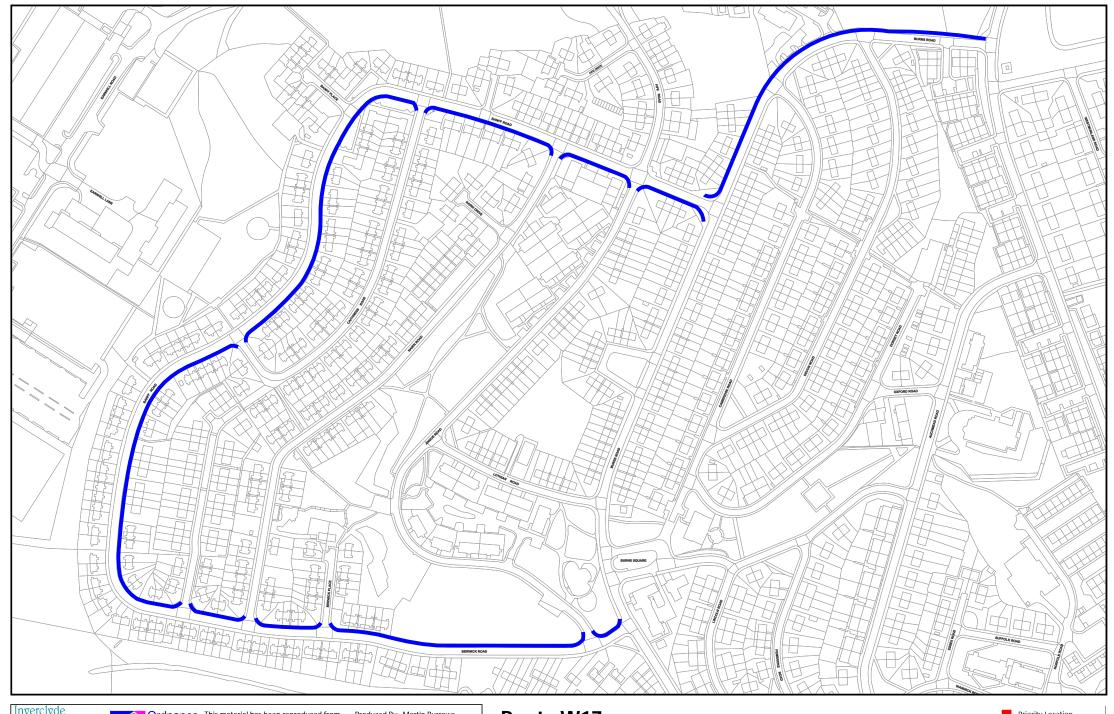
& Commercial Services Licensed System Supplier Ingleston Park Cartsburn Street Greenock PA15 4UE

the permission of the Controller of Her Majesty's Stationery Office. © Crown copyright.

Scale: 1:4500

Path/stairs from Burns Rd to Auchmead Rd added 2020/21

Other (Hand Tools Only)



Invercisde
Head of Environmental
& Commercial Services
Ingleston Park
Cartsburn Street
Greenock PA15 4UE

Ordnance Survey icensed System Supplier

This material has been reproduced from Ordnance Survey digital map data with the permission of the Controller of Her Majesty's Stationery Office.

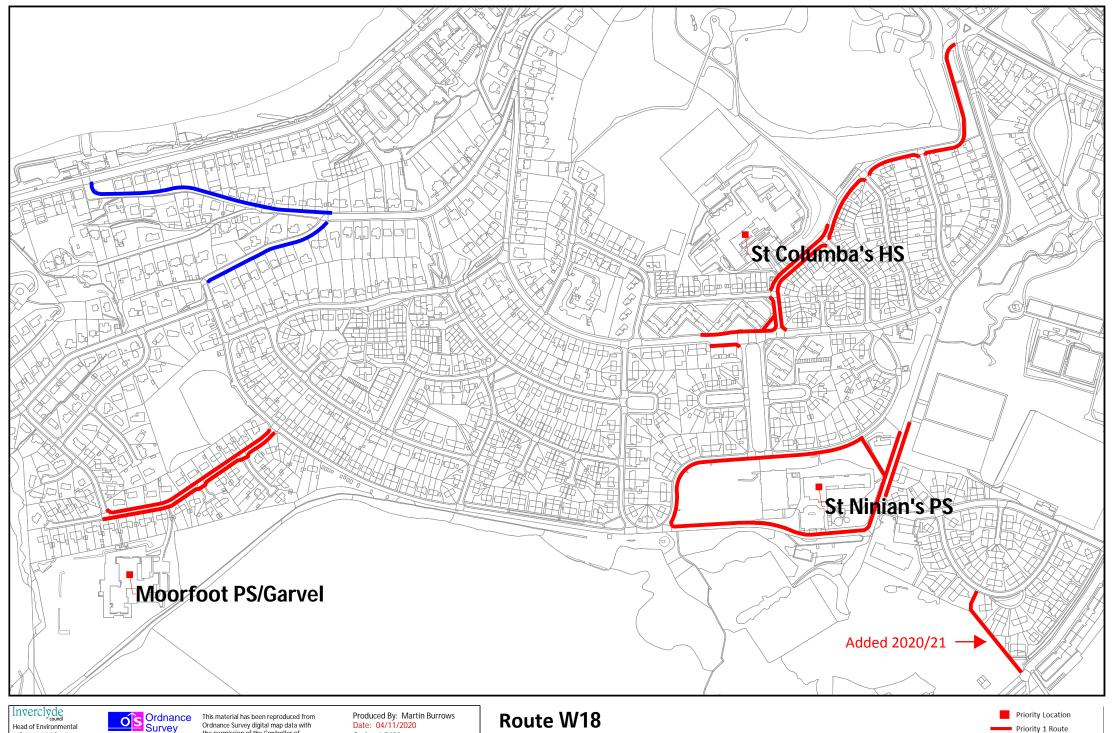
© Crown copyright. Licensed System Supplier

Licence Number: 100023421

Produced By: Martin Burrows Date: 22/10/2015

Scale: 1:3499





Ordnance Survey Licensed System Supplier

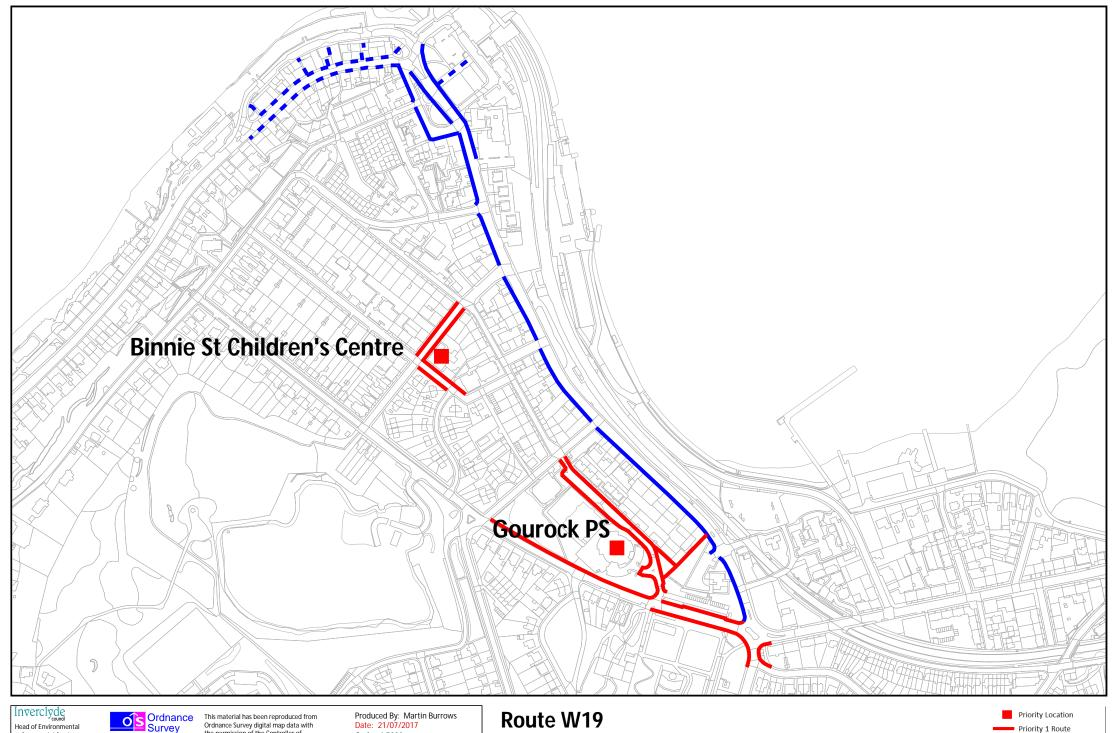
Ordnance Survey digital map data with the permission of the Controller of Her Majesty's Stationery Office. © Crown copyright.

Scale: 1:5499

Route W18

Path from Larkfield Rd to Mathie Cres added 2020/21

Priority 1 Route Other Other (Hand Tools Only)



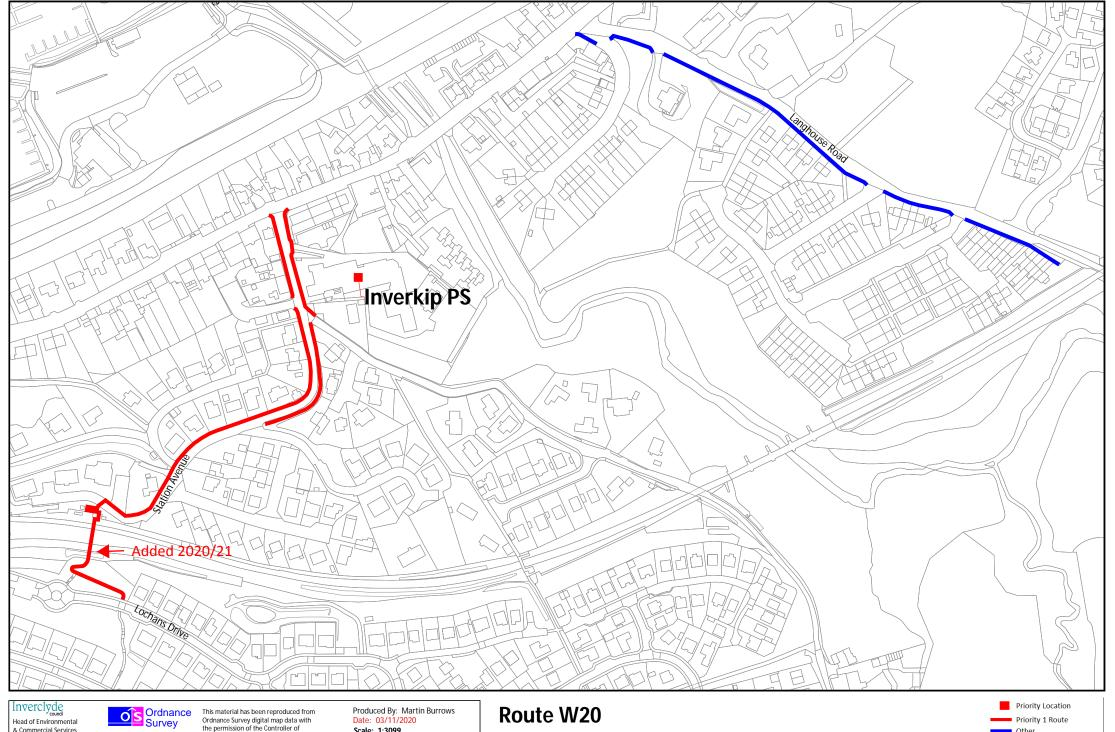
Ordnance Survey Licensed System Supplier

the permission of the Controller of Her Majesty's Stationery Office. © Crown copyright.

Licence Number:

Scale: 1:5000

Priority 1 Route Other Other (Hand Tools Only)



Licensed System Supplier

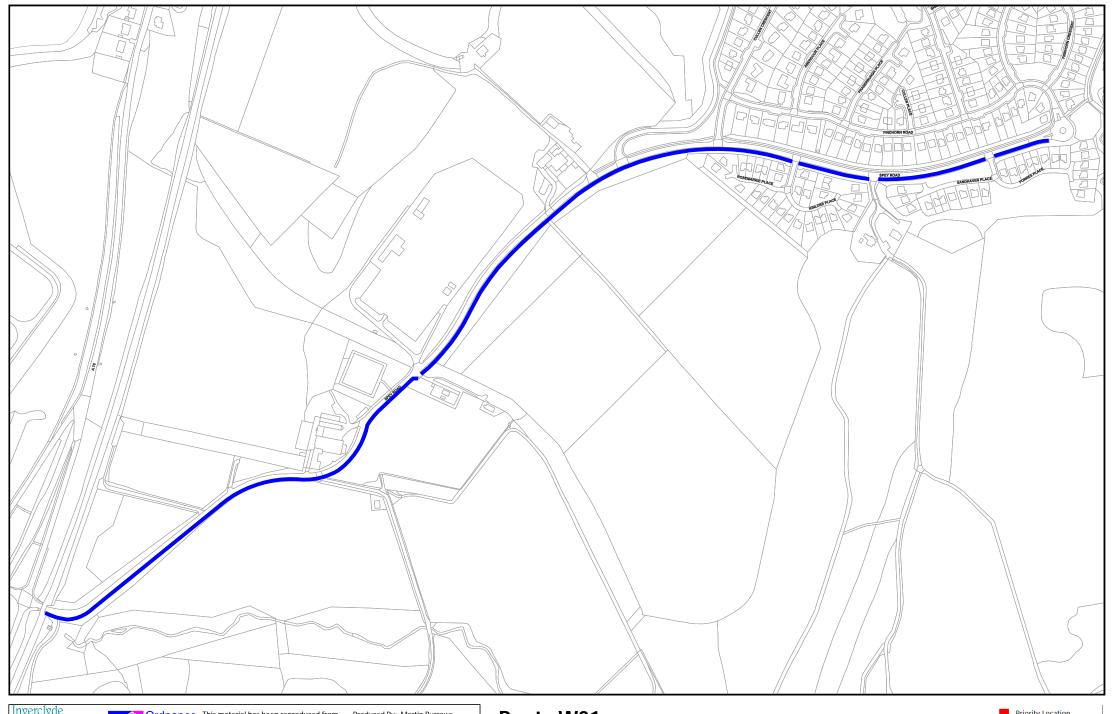
Her Majesty's Stationery Office. © Crown copyright.

Licence Number:

Scale: 1:3099

Path/footbridge from Lochans Dr to Station Ave added 2020/21

Other Other (Hand Tools Only)



Invercivde
Head of Environmental
& Commercial Services
Ingleston Park
Cartsburn Street
Greenock PA15 4UE

Licensed System Supplier

Ordnance
Survey
icensed System Supplier

This material has been reproduced from Ordnance Survey digital map data with the permission of the Controller of Her Majesty's Stationery Office.

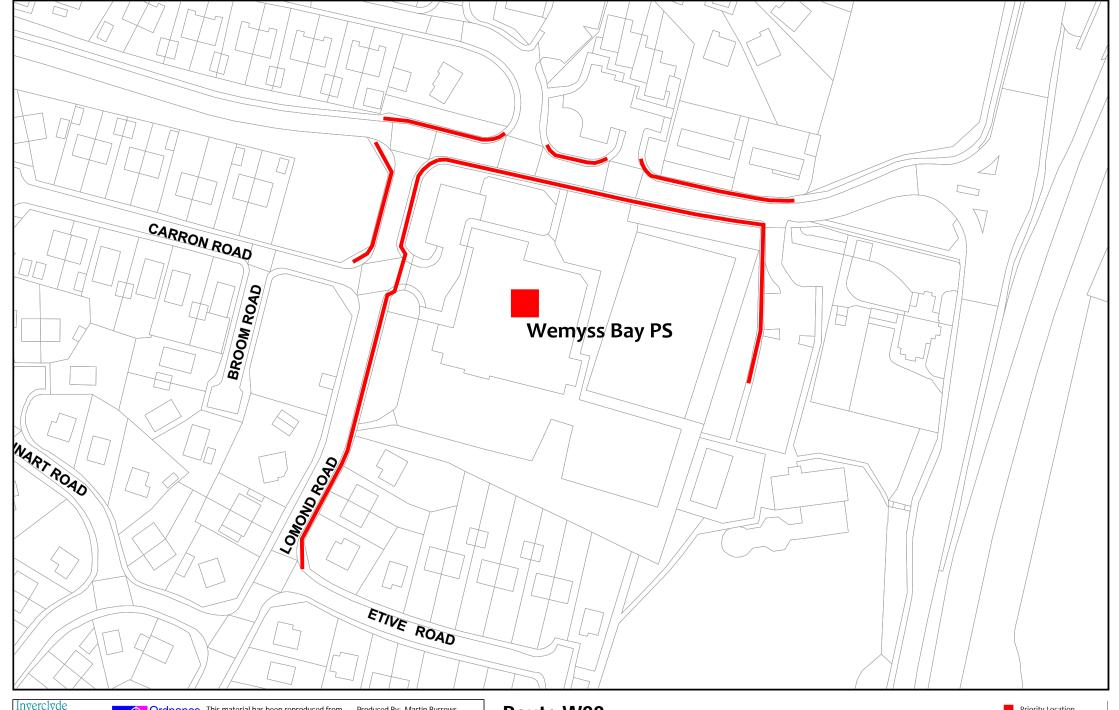
© Crown copyright.

Licence Number: 100023421

Produced By: Martin Burrows Date: 22/10/2015

Scale: 1:5000





Inverciyde
Head of Environmental
& Commercial Services Ingleston Park Cartsburn Street Greenock PA15 4UE

Licensed System Supplier

Ordnance Survey

This material has been reproduced from Ordnance Survey digital map data with the permission of the Controller of Her Majesty's Stationery Office. © Crown copyright.

Licence Number: 100023421

Produced By: Martin Burrows Date: 22/10/2015 Scale: 1:1300

